Journal of Threatened

Building evidence for conservation globally

SMALL WILD CATS SPECIAL ISSUE

PLATINUM OPEN ACCESS

10.11609/jott.2020.12.2.15219-15278 www.threatenedtaxa.org

17 February 2020 (Online & Print) Vol. 12 | No. 2 | 15219–15278

ISSN 0974-7907 (Online) ISSN 0974-7893 (Print)



Publisher

Wildlife Information Liaison Development Society www.wild.zooreach.org

Host **Zoo Outreach Organization** www.zooreach.org

No. 12, Thiruvannamalai Nagar, Saravanampatti - Kalapatti Road, Saravanampatti, Coimbatore, Tamil Nadu 641035, India Ph: +91 9385339863 | www.threatenedtaxa.org

Email: sanjay@threatenedtaxa.org

EDITORS

Founder & Chief Editor

Dr. Sanjay Molur

Wildlife Information Liaison Development (WILD) Society & Zoo Outreach Organization (ZOO), 12 Thiruvannamalai Nagar, Saravanampatti, Coimbatore, Tamil Nadu 641035, India

Deputy Chief Editor Dr. Neelesh Dahanukar

Indian Institute of Science Education and Research (IISER), Pune, Maharashtra, India

Managing Editor

Mr. B. Ravichandran, WILD/ZOO, Coimbatore, India

Associate Editors

Dr. B.A. Daniel, ZOO/WILD, Coimbatore, Tamil Nadu 641035, India Dr. Mandar Paingankar, Department of Zoology, Government Science College Gadchiroli, Chamorshi Road, Gadchiroli, Maharashtra 442605, India Dr. Ulrike Streicher, Wildlife Veterinarian, Eugene, Oregon, USA Ms. Priyanka Iyer, ZOO/WILD, Coimbatore, Tamil Nadu 641035, India

Editorial Board Ms. Sally Walker

Founder/Secretary, ZOO, Coimbatore, India

Dr. Robert Lacv

Department of Conservation Biology, Chicago Zoological Society (also known as the Brookfield Zoo), Brookfield, Illinois 60513 USA; and Committee on Evolutionary Biology, University of Chicago

Dr. Russel Mittermeier

Executive Vice Chair, Conservation International, Arlington, Virginia 22202, USA

Prof. Mewa Singh Ph.D., FASc, FNA, FNASc, FNAPsy

Ramanna Fellow and Life-Long Distinguished Professor, Biopsychology Laboratory, and Institute of Excellence, University of Mysore, Mysuru, Karnataka 570006, India; Honorary Professor, Jawaharlal Nehru Centre for Advanced Scientific Research, Bangalore; and Adjunct Professor, National Institute of Advanced Studies, Bangalore

Dr. Ulrike Streicher, DVM

Wildlife Veterinarian / Wildlife Management Consultant, 1185 East 39th Place, Eugene, OR 97405, USA

Stephen D. Nash

Scientific Illustrator, Conservation International, Dept. of Anatomical Sciences, Health Sciences Center, T-8, Room 045, Stony Brook University, Stony Brook, NY 11794-8081, USA

Dr. Fred Pluthero

Toronto, Canada

Dr. Martin Fisher

Senior Associate Professor, Battcock Centre for Experimental Astrophysics, Cavendish Laboratory, JJ Thomson Avenue, Cambridge CB3 OHE, UK

Dr. Ulf Gärdenfors

Professor, Swedish Species Information Center, SLU, Uppsala, Sweden

Dr. John Fellowes

Honorary Assistant Professor, The Kadoorie Institute, 8/F, T.T. Tsui Building, The University of Hong Kong, Pokfulam Road, Hong Kong

Dr. Philip S. Miller

Senior Program Officer, Conservation Breeding Specialist Group (SSC/IUCN), 12101 Johnny Cake Ridge Road, Apple Valley, MN 55124, USA

Prof. Dr. Mirco Solé

Universidade Estadual de Santa Cruz, Departamento de Ciências Biológicas, Vicecoordenador do Programa de Pós-Graduação em Zoologia, Rodovia Ilhéus/Itabuna, Km 16 (45662-000) Salobrinho, Ilhéus - Bahia - Brasil

English Editors

Mrs. Mira Bhojwani, Pune, India Dr. Fred Pluthero, Toronto, Canada Mr. P. Ilangovan, Chennai, India

Web Design Mrs. Latha G. Ravikumar, ZOO/WILD, Coimbatore, India

Typesetting

Mr. Arul Jagadish, ZOO, Coimbatore, India Mrs. Radhika, ZOO, Coimbatore, India Mrs. Geetha, ZOO, Coimbatore India Mr. Ravindran, ZOO, Coimbatore India

Fundraising/Communications

Mrs. Payal B. Molur, Coimbatore, India

Editors/Reviewers Subject Editors 2016-2018

Fungi

Dr. B. Shivaraju, Bengaluru, Karnataka, India Prof. Richard Kiprono Mibey, Vice Chancellor, Moi University, Eldoret, Kenya Dr. R.K. Verma, Tropical Forest Research Institute, Jabalpur, India Dr. V.B. Hosagoudar, Bilagi, Bagalkot, India

- Dr. Vatsavaya S. Raju, Kakatiay University, Warangal, Andhra Pradesh, India
- Dr. D.J. Bhat, Retd. Professor, Goa University, Goa, India

Plants

- Dr. G.P. Sinha, Botanical Survey of India, Allahabad, India
- Dr. N.P. Balakrishnan, Ret. Joint Director, BSI, Coimbatore, India
- Dr. Shonil Bhagwat, Open University and University of Oxford, UK
- Prof. D.J. Bhat, Retd. Professor, Goa University, Goa, India
- Dr. Ferdinando Boero, Università del Salento, Lecce, Italy
- Dr. Dale R. Calder, Royal Ontaro Museum, Toronto, Ontario, Canada
- Dr. Cleofas Cervancia, Univ. of Philippines Los Baños College Laguna, Philippines
- Dr. F.B. Vincent Florens, University of Mauritius, Mauritius
- Dr. Merlin Franco, Curtin University, Malaysia
- Dr. V. Irudayaraj, St. Xavier's College, Palayamkottai, Tamil Nadu, India
- Dr. B.S. Kholia, Botanical Survey of India, Gangtok, Sikkim, India
- Dr. Pankaj Kumar, Kadoorie Farm and Botanic Garden Corporation, Hong Kong S.A.R., China
- Dr. V. Sampath Kumar, Botanical Survey of India, Howrah, West Bengal, India
- Dr. A.J. Solomon Raju, Andhra University, Visakhapatnam, India
- Dr. Vijayasankar Raman, University of Mississippi, USA
- Dr. B. Ravi Prasad Rao, Sri Krishnadevaraya University, Anantpur, India
- Dr. K. Ravikumar, FRLHT, Bengaluru, Karnataka, India
- Dr. Aparna Watve, Pune, Maharashtra, India
- Dr. Qiang Liu, Xishuangbanna Tropical Botanical Garden, Yunnan, China Dr. Noor Azhar Mohamed Shazili, Universiti Malaysia Terengganu, Kuala Terengganu, Malavsia
- Dr. M.K. Vasudeva Rao, Shiv Ranjani Housing Society, Pune, Maharashtra, India

Prof. A.J. Solomon Raju, Andhra University, Visakhapatnam, India

- Dr. Mandar Datar, Agharkar Research Institute, Pune, Maharashtra, India
- Dr. M.K. Janarthanam, Goa University, Goa, India
- Dr. K. Karthigeyan, Botanical Survey of India, India
- Dr. Errol Vela, University of Montpellier, Montpellier, France Dr. P. Lakshminarasimhan, Botanical Survey of India, Howrah, India
- Dr. Larry R. Noblick, Montgomery Botanical Center, Miami, USA Dr. K. Haridasan, Pallavur, Palakkad District, Kerala, India
- Dr. Analinda Manila-Fajard, University of the Philippines Los Banos, Laguna, Philippines Dr. P.A. Sinu, Central University of Kerala, Kasaragod, Kerala, India

Invertebrates

Dr. R.K. Avasthi, Rohtak University, Haryana, India

- Dr. D.B. Bastawade, Maharashtra, India
- Dr. Partha Pratim Bhattacharjee, Tripura University, Suryamaninagar, India



Journal of Threatened Taxa | www.threatenedtaxa.org | 17 February 2020 | 12(2): 15219–15220
ISSN 0974-7907 (Online) | ISSN 0974-7893 (Print)
PLATINUM
OPEN ACCESS

DOI: https://doi.org/10.11609/jott.5770.12.2.15219-15220 #5770 | Received 11 February 2020



Foreword to the second special issue on small wild cats

Angie Appel¹ & Shomita Mukherjee²

¹ Wild Cat Network, 56470 Bad Marienberg, Germany.
 ² Salim Ali Centre for Ornithology and Natural History, Anaikatty, Coimbatore, Tamil Nadu 641108, India.
 ¹ angie@wildkatze.org (corresponding author), ² shomitam@gmail.com

We are delighted to present the second special issue on small wild cats that covers seven species with important updates on their distribution, tenacity and adaptability. Obtaining such information is now possible because of camera trapping becoming affordable and popular. The enthusiasm of the authors who contributed to this issue will hopefully inspire you.

Two contributions focus on the Iberian Lynx *Lynx pardalis*, one of the most endangered wild cat species in the world (Simón 2011). One accounts of a population that benefits from a long-term conservation program in southern Spain, where reintroduced Iberian Lynx have been settling in agricultural land since 2011. The other contribution sheds light on the trophic niche of an isolated population in central Spain. It shows that molecular methods are gaining prominence when studying cryptic taxa.

The European Wildcat *Felis silvestris* is the only Wildcat population living on a volcanic island (Anile et al. 2009). In 2009, camera traps set up around Mount Etna in Sicily detected an individual that was again photographed in 2018 at the very same spot!

The Jungle Cat *Felis chaus*, however, was recorded for the first time in a landscape where nobody would have expected it: in a remote valley above 3,000m in the Annapurna Himalaya. On the other hand, in northern Pakistan, it was detected amidst factory buildings.

The Asiatic Golden Cat *Catopuma temminckii* was first reported in 1831 to inhabit the Himalayan foothills in Nepal (Hodgson 1831). In 176 years, it was photographed only twice in Nepal, viz, in May 2009 by Ghimirey & Pal (2009) and in November 2017 by Rai et al. (2019) in the country's eastern part. Farther west, it remained elusive until a team of researchers ventured into the central Himalaya. It was also photographed in far eastern Bhutan – an account that again reveals its many costumes.

0 0

The Flat-headed Cat *Prionailurus planiceps* is perhaps the most cryptic small wild cat, as it lives in almost impenetrable landscapes. Incidental observations in peat swamp forests in northern Borneo provide insight into its secretive lifestyle.

The Pampas Cat *Leopardus colocolo* is widely distributed in South America but was recorded in northwestern Peru only in 2016 (Garcia-Olaechea & Hurtado 2016). Both authors have been working in this area ever since and now share their findings about the Pampas Cat and another little known carnivore.

The Andean Cat *Leopardus jacobita* is endemic to the highlands of the Andes, where a skin turned up in an unexpected location in northwestern Argentina. This finding bridges a gap between two evolutionarily significant units of this little known species.

Date of publication: 17 February 2020 (online & print)

Copyright: © Appel & Mukherjee 2020. Creative Commons Attribution 4.0 International License. JoTT allows unrestricted use, reproduction, and distribution of this article in any medium by providing adequate credit to the author(s) and the source of publication.



Citation: Appel, A. & S. Mukherjee (2020). Foreword to the second special issue on small wild cats. *Journal of Threatened Taxa* 12(2): 15219–15220. https://doi. org/10.11609/jott.5770.12.2.15219-15220

The authors of the first and second special issues covered work on 16 small wild cats living in 15 countries. These special issues are a good platform for sharing information that is crucial for planning conservation measures.

We thank the following people for reviewing the submitted manuscripts for this special issue: Pedro Monterroso, Aitor Gastón, Carl Traeholt, Andrew Hearn, Azlan Mohamed, Jennifer McCarthy, Tashi Dhendup, Jimmy Borah, André da Pinto Silva, Sriyanie Miththapala, Zaheer Khan, Flavia Tirelli, Susan Walker, Matthias Waltert, Jorge Lozano, Galo Zapata-Ríos, Claudia Kanda, Juan Ignacio Reppucci, Arash Ghoddousi, Carlos Fernandes, Tawqir Bashir, Wyatt Petersen, Priya Singh, Babu Ram Lamicchane, and Yadav Ghimirey.

We look forward to your experiences and endeavors in the world of small wild cats. Stay fascinated !!

References

- Anile, S., L. Bizzarri & B. Ragni (2009). Camera trapping the European Wildcat (*Felis silvestris silvestris*) in Sicily (southern Italy): preliminary results. *Hystrix: Italian Journal of Mammalogy* 20(1): 55–60. https:// doi.org/10.4404/hystrix-20.1-4433
- Garcia-Olaechea, A. & C.M. Hurtado (2016). Pampas Cat conservation in northwestern Peru. *Small Wild Cat Conservation News* 2: 10.
- Ghimirey, Y. & P. Pal (2009). First camera trap image of Asiatic Golden Cat in Nepal. *Cat News* 51: 19.
- Hodgson, B.H. (1831). Some account of a new species of *Felis*. *Gleanings* in Science III: 177–178.
- Rai, J., K. Yadav, S. GC, R. Acharya, K. Thapa & Y. Ghimirey (2019). First record of Asiatic Golden Cat from Tinjure-Milke-Jaljale Area, Nepal. *Cat News* 69: 31.
- Simón, M.A. (ed.) (2012). Ten years conserving the Iberian Lynx. Consejería de Agricultura, Pesca y Medio Ambiente. Junta de Andalucía, Seville, 328pp.



 Journal of Threatened Taxa | www.threatenedtaxa.org | 17 February 2020 | 12(2): 15221–15228

 ISSN 0974-7907 (Online) | ISSN 0974-7893 (Print)
 PLATINUM OPEN ACCESS

 DOI: https://doi.org/10.11609/jott.4829.12.2.15221-15228
 COEN ACCESS

 #4829 | Received 16 January 2019 | Final received 05 June 2019 | Finally accepted 09 October 2019
 COEN ACCESS



Breaking barriers: Iberian Lynx *Lynx pardinus* Temminck, 1827 (Mammalia: Carnivora: Felidae) colonizing Olive groves

Germán Garrote ¹⁽⁰⁾, José Francisco Bueno ²⁽⁰⁾, Manuel Ruiz ³⁽⁰⁾, Santiago de Lillo ⁴⁽⁰⁾, José Manuel Martin ⁵⁽⁰⁾, Manuel Moral ⁶⁽⁰⁾ & Miguel Angel Simón ⁷⁽⁰⁾

^{1,2,3,4,5,6} Agencia de Medio Ambiente y Agua de Andalucía, c/ Johan Gutenberg s/n, Isla de la Cartuja, 41092, Seville, Spain. ⁷ Consejería de Medio Ambiente de la Junta de Andalucía, c/ Doctor Eduardo García-Triviño López, 15. 23009, Jaén, Spain. ¹ gergarrote@gmail.com (corresponding author), ² jfrancisco.bueno@juntadeandalucia.es, ³ manuel.ruiz@juntadeandalucia.es, ⁴ santiago.lillo@juntadeandalucia.es, ⁵ jmanuel.martin@juntadeandalucia.es, ⁶ mmoral@agenciamedioambienteyagua.es, ⁷ miguelsimon03@gmail.com

Abstract: In recent years, the Andújar-Cardeña Iberian Lynx *Lynx pardinus* population has grown both in number and in occupied surface area. This feline has spread into areas surrounding existing population nuclei and occupied new habitats including human-dominated areas and tree crops. Here we describe this colonization process and the evolution of the Iberian Lynx populations in the Olive *Olea europaea* groves that surround typical Lynx scrub habitats in Andújar-Cardeña. Our findings were obtained through radio-tracking, camera trapping and European Rabbit *Oryctolagus cuniculus* monitoring. Two colonized areas—Zocueca and Marmolejo-Montoro—were identified in which Olive cultivation is predominant. Since 2011, a total of 45 and 50 different individuals have been detected in Zocueca and Marmolejo-Montoro, respectively. At present, 19 individuals are known to live in Zocueca and 29 in Marmolejo-Montoro. The main cause of mortality is road-kills. Our results suggest that the Iberian Lynx is capable of colonizing human-modified areas such as agricultural land provided that they can support high-density Rabbit populations and the causes of non-natural mortality are minimized.

Keywords: Agricultural land, camera trapping, human-dominated habitat, radio telemetry, Sierra Morena.

Resumen: En los últimos años, la población de lince ibérico de Andújar-Cardeña ha crecido tanto en número como en superficie ocupada. Este felino se ha extendido a áreas que rodean los núcleos de población existentes y ha ocupado nuevos hábitats, incluyendo áreas dominadas por humanos y cultivos arbóreos. En este trabajo se describe este proceso de colonización y la evolución de las poblaciones de lince ibérico en los olivares Olea europaea que rodean sus hábitats típicos de matorral mediterráneo en Andújar-Cardeña. Nuestros hallazgos se obtuvieron mediante radioseguimiento, fototrampeo y seguimiento de la población de conejos. Se identificaron dos áreas colonizadas, Zocueca y Marmolejo-Montoro, en las que predomina el cultivo del olivo. Desde 2011, se han detectado un total de 45 y 50 individuos diferentes en Zocueca y Marmolejo-Montoro, respectivamente. En la actualidad, se sabe que 19 individuos viven en Zocueca y 29 en Marmolejo-Montoro. La principal causa de mortalidad son los atropellos. Nuestros resultados sugieren que el lince ibérico es capaz de colonizar áreas modificadas por humanos, como tierras agrícolas, siempre que existan poblaciones de conejos de alta densidad y se minimicen las causas de la mortalidad no natural.

Editor: Angie Appel, Wild Cat Network, Bad Marienberg, Germany.

Date of publication: 17 February 2020 (online & print)

Citation: Garrote, G., J.F. Bueno, M. Ruiz, S. de Lillo, J.M. Martin, M. Moral & M.A. Simón (2020). Breaking barriers: Iberian Lynx Lynx pardinus Temminck, 1827 (Mammalia: Carnivora: Felidae) colonizing Olive groves. Journal of Threatened Taxa 12(2): 15221–15228. https://doi.org/10.11609/jott.4829.12.2.15221-15228

Copyright: © Garrote et al. 2020. Creative Commons Attribution 4.0 International License. JoTT allows unrestricted use, reproduction, and distribution of this article in any medium by providing adequate credit to the author(s) and the source of publication.

Funding: LIFE Project 10NAT/ES/570.

Competing interests: The authors declare no competing interests.

Author details: DR. GERMÁN GARROTE has been working in research and conservation of the Iberian Lynx since 2000. JOSÉ FRANCISCO BUENO, MANUEL RUIZ, SANTIAGO DE LILLO, JOSÉ MANUEL MARTIN and MANUEL MORAL are field assistants of the Iberian Lynx conservation program of the Agencia de Medio Ambiente y Agua de Andalucía, Spain. MIGUEL ÁNGEL SIMÓN was the director of this program for 20 years and is now retired.

Author contribution: Germán Garrote designed the study, conducted the field surveys, compiled the data and wrote this manuscript. Bueno, Ruiz, Lillo, Martin and Moral conducted the field surveys. M.A.SImon wrote this manuscript.

Acknowledgements: The study was supported by the LIFE Project 10NAT/ES/570 "Recovery of the historical distribution of the Iberian Lynx (Lynx pardinus) in Spain and Portugal".









INTRODUCTION

The global expansion of human activities has had profound consequences for wildlife (Gaynor et al. 2018). Human-induced habitat degradation and loss, prey depletion and poaching are widely recognized as the main threats to carnivores (Karanth et al. 2004; Groenendijk et al. 2015; Wolf & Ripple 2016), causing widespread declines in their populations (Carter & Rosas 1997; Lodé et al. 2001; Ripple et al. 2014). Nevertheless, in recent decades a certain stabilization or even increase in the abundance of some carnivore populations has taken place owing foremost to protective legislation, greater public concern and a variety of policies that encourage co-existence between humans and carnivores (Recharte & Bodmer 2010; Chapron et al. 2014). Some carnivore species can now settle in and use humanaltered landscapes if there are no human activities that act as impediments (Dellinger et al. 2013; Garrote et al. 2013). Thus, understanding and then managing carnivore responses to landscape heterogeneity and to the human-driven changes occurring therein are now two main priorities in ecological research and applied conservation techniques (Fahrig et al. 2011).

The Iberian Lynx Lynx pardinus is an Iberian endemic specialist predator whose staple prey is the European Rabbit Oryctolagus cuniculus (Fedriani et al. 1999; Gil-Sánchez et al. 2006). Its populations dropped dramatically in the 20th century (Gil-Sánchez & McCain 2011) to the point that at the beginning of the 21st century, less than 100 Lynx were estimated to remain in just two isolated populations in eastern Sierra Morena and Doñana (Simón et al. 2012; Guzmán et al. 2004). This decline was attributed to the combined effects of habitat destruction and fragmentation, declines in European Rabbit abundance, and hunting and/or poaching (Guzman et al. 2004; Rodríguez & Delibes 2004). As a result, the species was listed as Critically Endangered in 2002 (Cat Specialist Group 2002). Since then, the Iberian Lynx population increased significantly in size due to measures carried out as part of conservation projects (Simón et al. 2012) designed to increase the carrying capacity of occupied habitats by enhancing European Rabbit populations, reducing known causes of mortality, and creating new populations through reintroductions (Simón et al. 2012). These actions succeeded in population recovery, so that the Iberian Lynx was downlisted to Endangered in 2015 (Rodríguez & Calzada 2015). By 2017, the minimun number of Iberian Lynx detected in the wild was estimated at 589 individuals (Simón 2018). Specifically, the population in

Andújar-Cardeña rose from 79 individuals in an area of 153km² in 2004 to 195 individuals detected in 520km² in 2017. During the period of 13 years, the Lynx has spread to areas surrounding its main remnant population nuclei that contain apparently suboptimal habitats such as humanized areas and tree crops (Garrote et al. 2013, 2016).

On the southeastern edge of the range of the Andújar-Cardeña Lynx population, the Mediterranean scrubland borders vast swathes of intensively cultivated Olive *Olea europaea* groves. The first Lynx to establish territories here were detected in 2012, and the first breeding attempt in this type of habitat was recorded in 2013 (Garrote et al. 2015). Thereafter, more Lynx began to occupy this area and a new Lynx subpopulation was established 8km to the south of the main population in an area dominated by Olive groves. Below, we describe the colonization process and evolution of the Iberian Lynx populations that now thrive in these new habitats.

STUDY AREAS

Andújar-Cardeña in eastern Spain's Sierra Morena (Figure 1) is an area with low mountains covered by wellpreserved Mediterranean forests and scrublands where most of the land is occupied by large hunting reserves. It is located between Guadalmellato (25km to the west) and Guarrizas (30km to the east), where Iberian Lynx were reintroduced since 2010. By 2017, the minimum number of individuals detected in Guadalmellato and Guarrizas were 82 and 85 individuals, respectively (Simón 2018). On the southern to southeastern edge of Andujar-Cardeña, the Mediterranean scrubland borders two large areas of intensive Olive cultivation consisting of old trees set in parallel lines, Marmolejo-Montoro and Zocueca. Due to the intensive management of these groves, few patches of shrubs or meadows still exist, the only exceptions to this uniformity being small rocky outcrops that cannot be managed, scattered stands of Mastic Tree Pistacia lentiscus and Holly Oak Quercus coccifera, and narrow (< 2m) gullies lined with Giant Cane Arundo donax and young White Poplar Populus alba. To the south of both areas flows the Guadalquivir River, which is surrounded by a gallery forest consisting mainly of White Poplar.

(

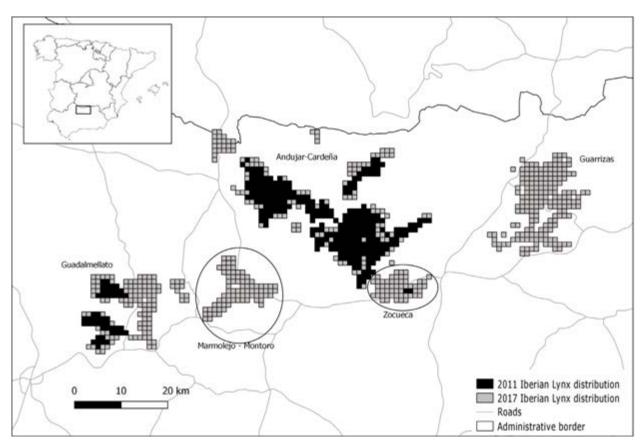


Figure 1. Iberian Lynx distribution in Sierra Morena, Andalucía. Guarrizas and Guadalmellato populations, created by reintroduction, are included. The study areas of Marmolejo-Montoro and Zocueca are shown by an ellipse.

MATERIALS AND METHODS

Our findings were obtained as part of the Iberian Lynx population-monitoring program carried out within the framework of the Iberian Lynx Life Project (see Simón 2012; Simón et al. 2012). This monitoring program employs radio-tracking, camera trapping and Rabbit population monitoring. Radio-tagged Lynxes were captured using double-entrance, electro-welded mesh box traps (2×0.5×0.5 m) baited with Rabbits where Lynx were trapped and then fitted with VHF radio collars (Wagener Collar, Brenaerham, Germany). The VHF radio-tracking routine consisted of obtaining 1–5 locations by triangulation each week. We used the Locate extension of the QGIS 2.2.0 (QGIS Development Team, 2014) program to obtain locations from the field data. Camera traps were deployed across the entire Iberian Lynx distribution area (Gil-Sánchez et al. 2011). During the year, signs of Lynx presence like tracks and excrements were searched for in the known distribution area and in its periphery. When such signs were detected in a new area, camera traps were installed to confirm

the species' presence and to attempt to identify the individuals present. In this way, we were able to identify the areas into which the species was expanding, which were then incorporated into the annual populationmonitoring program. We designed a camera trapping grid system each year, with a mean distance between cameras of 1.36±1.03 km. Surveys lasted from June to July until October to November to maximize detection of kittens. The camera stations were kept active for a period of two to five months, depending on efficiency and redundancy of captures. Cameras were baited with Lynx urine or with live bait, either Rabbits or Rock Pigeons Columba livia in wire cages inaccessible by Lynxes. Each camera trap was visited once a week allowing to download pictures, to replenish urine or batteries and to care for live bait. Due to high levels of human frequentation and unrestricted access, only Lynx urine was used as bait in the Olive groves to avoid camera theft. Two camera trap models were used in this study: Moultrie M880 and Covert II Assasin. Lynxes were individually identified on the basis of their spot pattern (Garrote et al. 2011). Fecundity was assessed

yearly by camera trapping through counting the number of kittens that accompanied each adult female after the breeding season. Therefore, our measure of fecundity is in regards to the number of kittens per territorial female detected during the period of post-weaning dependence (Monterroso et al. 2016). We identified a Lynx as territorial if the individual had breeding status, determined through detection of kittens, and/or if the camera trapping results or radiotracking data supported a non-overlapping surface (Gil-Sánchez et al. 2011). The information obtained from the camera traps and radiotracking enabled us to delimit the species' annual area of presence in a grid of 1x1 km².

European Rabbit populations were monitored using latrine counts (> 20 pellets in a circle with an area > 30cm²) along transects. Latrine counts are an indirect method that is frequently used to estimate relative Rabbit abundance over large areas (Virgós et al. 2003), which is calculated as a kilometric abundance index (KAI) of latrines. The complete Iberian Lynx distribution area was divided into 2.5×2.5 km² squares. Latrine counts were carried out along 4.5–7 km transects in each square. Sampling was conducted once a year in June and July at the end of the Rabbits' breeding season (June–July) when the populations reached their greatest density (Beltrán 1991).

RESULTS

Two areas dominated by Olive cultivation were identified as having been colonised by Iberian Lynx. The first, Zocueca, is located on the southeastern edge of the main population (Figure 1). A total of 56 camera traps were installed in this area from 2011 to 2017, yielding a sampling effort of 2,017 trap nights. A total of 46 different individuals were identified throughout the study period. The first Lynx was detected in 2011. In 2017, a minimum of 19 individuals were detected in an area of 53km² (Table 1).

The second area, Marmolejo-Montoro, lies 8km to the south-west of the main Andújar-Cardeña Lynx population. The first two Lynx were sighted and radio-detected here in 2013; one was a radio-collared individual from the main Andújar-Cardeña population (Table 1). A total of 58 camera traps were installed in this area from 2013 to 2017, yielding a sampling effort of 7,474 trap nights. A total of 50 different individuals were identified throughout the study period. In 2017, a minimum of 29 individuals had been detected in an area of 82km².

Nine Lynx with radio-collars were monitored in Zocueca and seven in Marmolejo-Montoro. Of these 16 individuals, seven were captured and radio-marked in



Image 1. Iberian Lynx in an Olive grove in Sierra Morena, Spain.

Table 1. Results of the Iberian Lynx population-monitoring in our study area.

	2011	2012	2013	2014	2015	2016	2017
ZOCUECA							
Individuals	1	4	12	11	10	14	19
Breeding females	0	0	2	3	3	4	4
Breeding events	0	0	1	2	1	3	4
Kittens	0	0	2	5	2	6	10
Kittens/breeding females	0	0	1	1.7	0.7	1.5	2.5
Surface	2	12	27	47	44	54	53
Rabbit abundance	-	-	22.5	18.8	18.9	26.2	19.5
Radio-tagged individuals	0	1	2	3	5	4	5
Camera-trap stations (trap nights)	2 (62)	2 (175)	5 (225)	5 (246)	20 (433)	11 (446)	11 (430)
MARMOLEJO-MONTORO							
Individuals			2	9	24	28	29
Breeding females			0	2	5	5	6
Breeding events			0	1	5	3	4
Kittens			0	2	13	9	8
Kittens/breeding females			0	1.0	2.6	1.8	1
Dead			0	0	0	3	2
Surface			8	19	73	85	82
Rabbit abundance			-	9.1	29.6	25.4	23.2
Radio-tagged individuals			1	1	1	6	6
Camera-trap stations (trap nights)			-	11 (1068)	14 (1146)	16 (2289)	17 (2971)

Olive groves in the study area; 10 were individuals that had been marked in other areas and had dispersed into the study area. These Lynx originated from the Andújar-Cardeña population (n=4), and from the individuals reintroduced into Guarrizas (n=3) and Guadalmellato (n=3) (Figure 1). One of the Lynx radio-marked in Marmolejo-Montoro established itself in Zocueca.

Rabbit abundances in the two areas are similar, with an annual average of 20.92+-3.59 latrines/km in Zocueca (years 2013–2017) and 21.84+-8.90 latrines/km in Marmolejo-Montoro (years 2014–2017).

A total of 11 Lynx breeding attempts were detected in Zocueca and 13 in Marmolejo-Montoro. Average fecundity was 1.46±0.70 and 1.68±0.69 kittens/year/ territorial female in Zocueca and Marmolejo-Montoro, respectively.

In all, 22 Lynx deaths were reported (Table 2), with road accidents being the most frequent cause of death in both populations (63%). Disease was the second commonest cause of death (18%): of the four known cases, one was a five-year-old territorial female that died of tuberculosis; and the other three were old animals that had lost their territories and had wandered into this area.

Table	2.	Cause-spec	ific mo	ortality	/ detected	in	the	Zocuec	a and
Marm	olej	jo-Montoro	Iberiar	Lynx	population	s in	the	period	2011-
2017.									

	Zocueca	Marmolejo-Montoro
Road-kill	10	4
Poaching	1	0
Disease	4	0
Fight	2	0
Total	17	5

DISCUSSION

Our results show that the Iberian Lynx has colonized the Olive groves that border the Mediterranean scrub habitats in the mountains of Andújar and Cardeña. When the Lynx's range was at its smallest and restricted to just Doñana and Andújar, the research showed that its preferred habitat was found to be Mediterranean shrublands (Palomares et al. 2000; Fernández et al. 2006). Specifically, Lynx showed a preference for areas with shrub cover of over 35%, rocky outcrops and high densities of European Rabbits (Palomares et al. 2000;



Image 2. Iberian Lynx in Zocueca, Spain.

Palomares 2001; Fernández et al. 2006), whereas arable areas and woody crops were identified as unsuitable habitats (Palomares 2001; Fernández et al. 2006). Nevertheless, our findings suggest that the ecology of the Iberian Lynx is more plastic than originally thought, and that it is able to use habitats including agricultural areas that were deemed unsuitable (Palomares et al. 2000). Although some patches of scrub must be present in the chosen agricultural areas, research shows that the Iberian Lynx can establish territories and even reproduce in areas with only 2% shrub cover as long as suitable Rabbit densities exist (Garrote et al. 2016).

The presence of this feline is dependent on Rabbit abundance, which directly affects its demography and, above all, its breeding rates (Monterroso et al. 2016). The appearance in 2011 of a new variant of the Rabbit Haemorrhagic Disease Virus (RHDV2), also known as Lagovirus europaeus GI.2 (hereafter GI.2; Le Pendu et al. 2017) in European Rabbit populations led to a decline of 60-70% in Rabbit populations in Andújar-Cardeña, which was followed by a fall of 45.5% in Lynx breeding rates from 1.36±0.12 kittens/year/territorial female before GI.2 to 0.13±0.07 (2011-2013; Monterroso et al. 2016). Emergency management actions implemented to alleviate the effects of GI.2 (i.e., Rabbit restocking operations and the setting up of supplementary feeding stations) prompted a significant increase in Lynx fecundity (2012-2017: 0.82±0.19 kittens/year/territorial female, unpublished data). Pre-GI.2 fecundity values,



Image 3. Iberian Lynx (kitten) in Zocueca, Spain.

however, have not yet been restored. In the Olive groves where Rabbit abundance was three times higher than in Andújar-Cardeña (07.13±0.62 latrines/km; unpublished data), Lynx fecundity reached 1.46±0.70 and 1.68±0.69 kittens/year/territorial female in Zocueca and Marmolejo-Montoro, respectively. These values are higher than the fecundity detected in the Andújar-Cardeña Lynx population during the same period and similar to values during the pre-GI.2 period. Evidently, Lynx breeding rates are not impeded by the use of Olive grove habitat.

The recovery of the Iberian Lynx population in Andújar-Cardeña was due to two main factors: (i) the carrying capacity of the habitat was increased by improving Rabbit populations and (ii) non-natural mortality was reduced (Simón et al. 2012; López et al. 2014). In the most remote areas where the impact of human presence is minimal, the main strategy employed was the reinforcement of Rabbit populations. In more peripheral areas, where Rabbit populations are strong enough to sustain the territorial Lynx's, the emphasis was put on reducing non-natural mortality via an antipoaching program, the identification of road black-spots and educational activities. As a consequence of these

conservation efforts, Lynx mortality (compared to figures from the 1980s and 1990s) has decreased significantly, not only in Andújar-Cardeña but throughout its whole range (Simón et al. 2012; Lopez et al. 2014). The highest abundance (n = 202 individuals) and density (0.72 individuals/km²) of the Lynx population in Andujar-Cardeña was reached between 2010 and 2011. This coincides with the completion of the conservation efforts to increase the carrying capacity of the Lynx. It was also during this time that the first Lynx was detected in the Olive groves. Almost simultaneously, the appearance of the aforementioned GI.2 caused a significant decline in Rabbit populations in areas of historical presence, reaching minimum densities in 2013 (Monterroso et al. 2016). Therefore, the process of colonization of Olive groves by the Lynx could be due to the search for new territories due to intraspecific competition, conditioned by demographic pressure, and subsequently exacerbated by the reduction in the carrying capacity of the medium due to the drastic decline of food. It is after the settlement of the first Lynx native to Andujar-Cardeña, when dispersing Lynx of the neighboring Guarrizas and Guadalmellato populations were detected.

It has become obvious that the Iberian Lynx can colonize areas such as Olive groves that have been altered by human activities, provided that good Rabbit populations exist and that mortality rates are kept to acceptable levels (López-Parra et al. 2012; Garrote et al. 2013; López et al. 2014). The colonization of these areas improved connectivity between Lynx populations in Andújar-Cardeña, Guarrizas and Guadalmellato, and stimulated a continuous exchange of individuals. Today, these populations can be considered a single metapopulation. The vast areas of agricultural land surrounding traditional Lynx habitats were always regarded as unsuitable and obstructing the species' expansion. Nevertheless, the historical absence of the Lynx in these areas could in fact be more closely tied to human-induced mortality than to any lack of habitat resources (Corsi et al. 1999; Gastón et al. 2016). Given the scarcity of European Rabbits in most Iberian habitats (Delibes-Mateos et al. 2014), agricultural areas with small patches of scrub could become the most Rabbitrich habitat in the Lynx's range (Calvete et al. 2004). Therefore, management should be orientated towards allowing small shrubby patches to be conserved in Olive groves and other agricultural areas. Likewise, vigorous actions must be implemented to reduce non-natural mortality, which would notably increase the useful surface available for Iberian Lynx.

REFERENCES

- Beltrán, J.F. (1991). Temporal abundance pattern of the wild Rabbit in Doñana, SW Spain. *Mammalia* 55(4): 591–599. https://doi. org/10.1515/mamm.1991.55.4.591
- Calvete, C., R. Estrada, E. Angulo & S. Cabezas-Ruiz (2004). Habitat factors related to wild Rabbit conservation in an agricultural landscape. *Landscape Ecology* 19(5): 533–544. https://doi. org/10.1023/B:LAND.0000036139.04466.06
- Carter, S. & F.C.W. Rosas (1997). Biology and conservation of the Giant Otter, *Pteronura brasiliensis*. Mammal Review 27(1): 1–26.
- Cat Specialist Group (2002). *Lynx pardinus*. The IUCN Red List of Threatened Species 2002: e.T12520A3352152. Downloaded on 8 October 2019.
- Chapron, G., P. Kaczensky, J.D.C. Linnell, M. von Arx, D. Huber, H. Andrén, J.V. López-Bao, M. Adamec, F. Álvares, O. Anders & L. Balčiauskas (2014). Recovery of large carnivores in Europe's modern human-dominated landscapes. *Science* 346(6216): 1517–1519. https://doi.org/10.1126/science.1257553
- Corsi, F., E. Dupre & L. Boitani (1999). A large-scale model of Wolf distribution in Italy for conservation planning. *Conserva ion Biology* 13(1): 150–159. https://doi.org/10.1046/j.1523-1739.1999.97269.x
- Delibes-Mateos, M., C. Ferreira, F. Carro, M.A. Escudero & C. Gortazar (2014). Ecosystem effects of variant Rabbit hemorrhagic disease virus, Iberian Peninsula. *Emerging Infectious Diseases* 20(12): 2166– 2168. https://doi.org/10.3201/eid2012.140517
- Dellinger, J.A., C. Proctor, T.D. Steury, M.J. Kelly & M.R. Vaughan (2013). Habitat selection of a large carnivore, the Red Wolf, in a human-altered landscape. *Biological Conservation* 157: 324–330. https://doi.org/10.1016/j.biocon.2012.09.004
- Fahrig, L., J. Baudry, L. Brotons, F.G. Burel, T.O. Crist, R.J. Fuller, C. Sirami, G.M. Siriwardena & J.L. Martin (2011). Functional landscape heterogeneity and animal biodiversity in agricultural landscapes. *Ecology Letters* 14(2): 101–112. https://doi.org/10.1111/j.1461-0248.2010.01559.x
- Fedriani, J., F. Palomares & M. Delibes (1999). Niche relations among three sympatric Mediterranean carnivores. Oecologia 121: 138. https://doi.org/10.1007/s004420050915
- Fernández, N., M. Delibes & F. Palomares (2006). Landscape evaluation in conservation: molecular sampling and habitat modeling for the Iberian Lynx. *Ecological Applications* 16(3): 1037–1049. https://doi. org/10.1890/1051-0761(2006)016[1037:LEICMS]2.0.CO;2
- Ferreras, P., P. Gaona, F. Palomares & M. Delibes (2001). Restore habitat or reduce mortality? Implications from a population viability analysis of the Iberian Lynx. *Animal Conservation* 4(3): 265–274. https://doi.org/10.1017/S1367943001001317
- Garrote G., G. Lopez, J.F. Bueno, M. Ruiz, S. Lillo & M.A. Simon (2016). Iberian Lynx (*Lynx pardinus*) breeding in Olive tree plantations. *Mammalia* 81(4): 405–409. https://doi.org/10.1515/ mammalia-2015-0124
- Garrote, G., G. López, J.M. Gil-Sánchez, E. Rojas, M. Ruiz, J.F. Bueno, S. de Lillo, J. Rodriguez-Siles, J.M. Martín, J. Pérez, M. García-Tardío, G. Valenzuela & M.A. Simón (2013). Human–felid conflict as a further handicap to the conservation of the critically endangered Iberian Lynx. *European Journal of Wildlife Research* 59(2): 287–290. https://doi.org/10.1007/s10344-013-0695-x
- Garrote, G., J. Fernández–López, G. López, G. Ruiz & M.A. Simon (2018). Prediction of Iberian Lynx road–mortality in southern Spain: a new approach using the MaxEnt algorithm. Animal Biodiversity and Conservation 41(2): 217–225. https://doi. org/10.32800/abc.2018.41.0217
- Garrote, G., R. Perez de Ayala, P. Pereira, F. Robles, N. Guzman, J.F. García, C. Iglesias, J. Hervás, I. Fajardo, M. Simón & J.L. Barroso (2011). Estimation of the Iberian Lynx (*Lynx pardinus*) population in the Donana area, SW Spain, using capturerecapture analysis of camera-trapping data. *European Journal of Wildlife Research* 57(2): 355–362. https://doi.org/10.1007/s10344-010-0440-7

Gastón, A., S. Blázquez-Cabrera, G. Garrote, M.C. Mateo-Sánchez, P.

Beier, M.A. Simón & S. Saura (2016). Response to agriculture by a woodland species depends on cover type and behavioural state: insights from resident and dispersing Iberian Lynx. *Journal of Applied Ecology* 53(3): 814–824. https://doi.org/10.1111/1365-2664.12629

- Gaynor K.M., C.E. Hojmowski, N.H. Carter & J.S. Brashares (2018). The influence of human disturbance on wildlife nocturnality. *Science* 360(6394): 1232–1235. https://doi.org/10.1126/science.aar7121
- Gil-Sánchez, J.M. & E.B. McCain (2011). Former range and decline of the Iberian Lynx (*Lynx pardinus*) reconstructed using verified records. *Journal of Mammalogy* 92(5): 1081–1090. https://doi. org/10.1644/10-MAMM-A-381.1
- Gil-Sánchez, J.M., E. Ballesteros-Duperón & J.F. Bueno-Segura (2006). Feeding ecology of the Iberian Lynx Lynx pardinus in eastern Sierra Morena (Southern Spain). Acta Theriologica 51: 85–90. https://doi. org/10.1007/BF03192659
- Gil-Sánchez, J.M., M. Moral, J. Bueno, J. Rodríguez-Siles, S. Lillo, J. Pérez, J.M. Martin, G. Valenzuela, G. Garrote, B. Torralba & M.A. Simon (2011). The use of camera trapping for estimating Iberian Lynx (*Lynx pardinus*) home ranges. *European Journal of Wildlife Research* 57(6): 1203–1211. https://doi.org/10.1007/s10344-011-0533-y
- Groenendijk, J., N. Duplaix, M. Marmontel, P. Van Damme & C. Schenck (2015). *Pteronura brasiliensis*. The IUCN Red List of Threatened Species 2015: e.T18711A21938411. Downloaded on 02 February 2019. https://doi.org/10.2305/IUCN.UK.2015-2.RLTS. T18711A21938411.en
- Guzmán J.N., F.J. García, G. Garrote, R. Perez & C. Iglesias (2004). El Lince Ibérico (*Lynx pardinus*) en España y Portugal. Censo – diagnóstico de sus poblaciones. Dirección General para la Biodiversidad, Madrid, 174pp.
- Karanth, K.U., R.S. Chundawat, J.D. Nichols & N. Kumar (2004). Estimation of Tiger densities in the tropical dry forests of Panna, Central India, using photographic capture–recapture sampling. *Animal Conservation* 7(3): 285–290. https://doi.org/10.1017/ S1367943004001477
- Le Pendu, J., J. Abrantes, S. Bertagnoli, J. Guitton, G. Le Gall-Reculé, A. Lopes, S. Marchandeau, F. Alda, T. Almeida, A. Célio, J. Bárcena, G. Burmakina, E. Blanco, C. Calvete, P. Cavadini, B. Cooke, K. Dalton, M. Delibes Mateos, W. Deptula, J. Eden, F. Wang, C. Ferreira, P. Ferreira, P. Foronda, D. Gonçalves, D. Gavier-Widén, R. Hall, B. Hukowska-Szematowicz, P. Kerr, J. Kovaliski, A. Lavazza, J. Mahar, A. Malogolovkin, R. Marques, S. Marques, A. Martin-Alonso, P. Monterroso, S. Moreno, G. Mutze, A. Neimanis, P. Niedzwiedzka-Rystwej, D. Peacock, F. Parra, M. Rocchi, C. Rouco, N. Ruvoën-Clouet, E. Silva, D. Silvério, T. Strive, G. Thompson, B. Tokarz-Deptula & P. Esteves (2017). Proposal for a unified classification system and nomenclature of lagoviruses. *Journal of General Virology* 98(7): 1658–1666. https://doi.org/10.1099/jgv.0.000840
- Lodé, T., J.P. Cormier & D.L. Jacques (2001). Decline in endangered species as an indication of anthropic pressures: the case of European Mink *Mustela lutreola* Western population. *Environmental Management* 28(6): 727–735. https://doi.org/10.1007/ s002670010257
- López-Parra, M., L. Fernández, G. Ruiz, J.M. Gil-Sánchez, M.A. Simón, G. López & P. Sarmento (2012). Change in demographic patterns of the Donana Iberian Lynx Lynx pardinus: management implications and conservation perspectives. *Oryx* 46(3): 403–413. https://doi. org/10.1017/S0030605311000676

- López, G., M. López-Parra, G. Garrote, L. Fernández, T. del Rey-Wamba, R. Arenas-Rojas, M. García-Tardío, G. Ruiz, I. Zorrilla, M. Moral & M.A. Simón (2014). Evaluating mortality rates and causalities in a critically endangered felid across its whole distribution range. *European Journal of Wildlife Research* 60(2): 359–366. https://doi. org/10.1007/s10344-013-0794-8
- Monterroso P, Germán Garrote, A. Serronha, E. Santos, M. Delibes-Mateos, J. Abrantes, R. Perez de Ayala, F. Silvestre, J. Carvalho, I. Vasco, A.M. Lopes, E. Maio, M.J. Magalhães, L.S. Mills, P. P.J. Esteves, M.A. Simón & P.C. Alves (2016). Disease-mediated bottomup regulation: An emergent virus affects a keystone prey, and alters the dynamics of trophic webs. *Scientific Reports* 6: 36072. https:// doi.org/10.1038/srep36072
- Palomares, F. (2001). Vegetation structure and prey abundance requirements of the Iberian Lynx: implications for the design of reserves and corridors. *Journal of Applied Ecology* 38(1): 9–18. https://doi.org/10.1046/j.1365-2664.2001.00565.x
- Palomares, F., M. Delibes, P. Ferreras, J.M. Fedriani, J. Calzada & E. Revilla (2000). Iberian Lynx in a fragmented landscape: predispersal, dispersal, and postdispersal habitats. *Conservation Biology* 14(3): 809–818. https://doi.org/10.1046/j.1523-1739.2000.98539.x
- **QGIS Development Team (2014).** QGIS Geographic Information System. Open Source Geospatial Foundation Project. https://www. ggis.org/en/site/. Accessed on 25 June 2017.
- Recharte, M. & R. Bodmer (2010). Recovery of the endangered Giant Otter Pteronura brasiliensis on the Yavari-Mirin and Yavari Rivers: a success story for CITES. Oryx 44(1): 83–88. https://doi.org/10.1017/ S0030605309990196
- Ripple, W.J., J.A. Estes, R.L. Beschta, C.C. Wilmers, E.G. Ritchie, M. Hebblewhite, J. Berger, B. Elmhagen, M. Letnic, M.P. Nelson & O.J. Schmitz (2014). Status and ecological effects of the world's largest carnivores. *Science* 343(6167): 1241484. https://doi.org/10.1126/ science.1241484
- Rodríguez, A. & M. Delibes (2004). Patterns and causes of non-natural mortality in the Iberian Lynx during a 40-year period of range contraction. *Biological Conservation* 118(2): 151–161. https://doi. org/10.1016/j.biocon.2003.07.018
- Rodríguez, A. & J. Calzada (2015). Lynx pardinus. The IUCN Red List of Threatened Species 2015: e.T12520A50655794. Downloaded in July 2015. https://doi.org/10.2305/IUCN.UK.2015-2.RLTS. T12520A50655794.en
- Simón, M.A. (ed.) (2012). Ten years conserving the Iberian Lynx. Consejería de Medio Ambiente, Pesca y Medio Ambiente. Junta de Andalucía, Seville, 328pp.
- Simón, M.A. (2018). Censo de las poblaciones Andaluzas de Lince Ibérico año 2017. Life+ Iberlince, Junta de Andalucía, Sevilla, 11pp.
- Simón, M.A., J.M. Gil-Sánchez, G. Ruiz, G. Garrote, E. McCain, L. Fernández, M. López-Parra, E. Rojas, R. Arenas-Rojas, T. del Rey, M. García-Tardío & G. López (2012). Reverse of the decline of the endangered Iberian Lynx. *Conservation Biology* 26(4): 731–736. https://doi.org/10.1111/j.1523-1739.2012.01871.x
- Virgós, E., S. Cabezas-Díaz, J. Lozano, A. Malo & D. López-Huertas (2003). Factors shaping European Rabbit abundance in continuous and fragmented populations of central Spain. *Acta Theriologica* 48(1): 113–122. https://doi.org/10.1007/BF03194271
- Wolf, C. & W. Ripple (2016). Prey depletion as a threat to the world's large carnivores. *Royal Society Open Science* 3(8): 160252. https:// doi.org/10.1098/rsos.160252





Iberian Lynx Lynx pardinus Temminck, 1827 (Mammalia: Carnivora: Felidae) in central Spain: trophic niche of an isolated population

Pedro Alfaya 100, Ariadna Invernón 200 & Germán Alonso 300

^{1,2,3} Department of Biodiversity, Ecology and Evolution, Complutense University of Madrid. Avda. José Antonio Nováis 12, 28040 Madrid, Spain.
¹palfaya@ucm.es (correspondence author), ²arinvern@ucm.es, ³galonso@ucm.es

Abstract: Understanding predator-prey relationships is fundamental to develop effective conservation plans. Between 2015 and 2018, we combed 21 transects, each 7km long, searching for Iberian Lynx *Lynx pardinus* scat within the province of Madrid in central Spain. In order to minimise inherent subjectivity of visual identification as much as possible, we performed a double specific nested polymerase chain reaction (PCR) followed by a primer extension assay addressed to two Iberian Lynx diagnostic single nucleotide polymorphisms. Forty-six scat samples were positively identified as belonging to Iberian Lynx through genetic analysis. From these, we extracted remains of consumed prey, which we determined to the lowest possible taxonomic level, mainly through hair identification. Identified prey was divided into four types: lagomorphs, small mammals, birds, and ungulates. The species' diet composition was described based on the frequency of occurrence (FO) of each prey and niche breadth, and also compared with prior knowledge of the species using four prior studies as a comparative reference through the calculation of the niche overlap value. The FO of lagomorphs (39%) was the lowest, while the FO of small mammals (54%) was the highest recorded to date. The niche breath (0.36) was higher than recorded in prior studies, but still showing the specialist character of the Iberian Lynx. Niche overlap was low (C = 0.49), showing differences in trophic niche between the population in our study area and the one studied in southern Spain. This indicates that the Iberian Lynx is adept at switching its main prey, an ability that has previously been firmly rejected. It is, however, capable of adapting to alternative prey more often than recorded to date, which could be a behavioural response to the patchy distribution of European Rabbit *Oryctolagus cuniculus* in the study area.

Keywords: Diet, lagomorphs, niche breadth, niche overlap, single nucleotide polymorphism.

Editor: Angie Appel, Wild Cat Network, Bad Marienberg, Germany.

Date of publication: 17 January 2020 (online & print)

Citation: Alfaya, P., A. Invernon & G. Alonso (2020). Iberian Lynx *Lynx pardinus* Temminck 1827 (Carnivora: Felidae) in central Spain: trophic niche of an isolated population. *Journal of Threatened Taxa* 12(2): 15229–15237. https://doi.org/10.11609/jott.5506.12.2.15229-15237

Copyright: [©] Alfaya et al. 2020. Creative Commons Attribution 4.0 International License. JoTT allows unrestricted use, reproduction, and distribution of this article in any medium by providing adequate credit to the author(s) and the source of publication.

Funding: Spanish Ministry of Agriculture, Food and Environment.

Competing interests: The authors declare no competing interests.

Author details: PEDRO ALFAYA is a honorary research fellow in the Ecology Department of the Universidad Complutense de Madrid. He is interested in species conservation, landscape ecology and statistical modelling, but currently he is working on environmental impact consulting. ARIADNA INVERNÓN: she is a Msc in ecology and collaborator of the Ecology Department of the Universidad Complutense de Madrid. GERMÁN ALONSO is a lecturer of Ecology in the Universidad Complutense Madrid. He has alternated his research activity with public positions, being always linked to environmental conservation, landscape ecology and land management.

Author contribution: PA made the bibliographic review, statistical analysis, wrote the manuscript and participated in scat collection. Al designed and carried out the identification of scat samples content. GA provides support and experience in field work, identification of scat content and also reviewed the manuscript.

Acknowledgements: We thank the Spanish Ministry of Agriculture, Food and Environment (16MNSV002) for funding our study. We also appreciate the effort of Pilar, Beatriz, and Alejandra for their hard work in the laboratory, and also to Javier and Jorge for their assistance in the fieldwork.



INTRODUCTION

The Iberian Lynx Lynx pardinus is endemic to the Iberian peninsula (Rodríguez & Delibes 1992), and is regarded as a trophic super specialist (Ferrer & Negro 2004). Since the 1950s, the Iberian Lynx population has declined continuously (Valverde 1963; Cabezas-Díaz et al. 2009). Only 93 individuals were recorded in 2002 (Guzmán et al. 2004). Following conservation measures such as reintroductions of captive-bred Iberian Lynxes in southern Spain, this population experienced a constant growth (Simón et al. 2011; Rodríguez & Calzada 2015), reaching 589 individuals in 2017 (Simón 2018). Furthermore, Cruz et al. (2019) confirmed the presence of Iberian Lynxes outside the currently known range of the species in the southern Iberian peninsula, suggesting the continued existence of a stable population in central Spain within the province of Madrid.

The diet of a species is a fundamental aspect of its ecology that depends mainly on the abundance and availability of prey types (Terraube & Arroyo 2011), but also on learning and experience of individuals (Shipley et al. 2009). A widespread phenomenon in many vertebrate and invertebrate taxa (Bolnick et al. 2003) is the socalled 'niche variation hypothesis'. This occurs when some co-occurring individuals of a species actively select different prey types in their shared environment (Araujo et al. 2011). The niche variation could be a response to two main factors: (i) change in environmental conditions that affects prey availability and prompts all individuals of a population to use a larger spectrum of resources, or (ii) each individual continues to use a narrow range of resources that diverges from conspecifics, thus minimizing the interspecific competition (Costa et al. 2008).

Understanding predator-prey relationships is fundamental to identify conservation priorities, prior to the design of conservation programmes for vulnerable or endangered species (Popp et al. 2018). Lacking information on these relationships could result in illinformed conservation strategies that lead to a failure of reaching conservation goals and at the same time to a gross waste of resources, as occurred in the Doñana National Park with the restocking of European Rabbits *Oryctolagus cuniculus* (Carro et al. 2019).

The knowledge about diet plasticity of a species is a keystone to assess the transferability of results obtained in a certain area to another, and for assessing whether an alternative management will provide similar results (Terraube & Arroyo 2011). A relevant descriptor of niche is breadth, which is a function of the proportion

of each resource used with regard to total consumed resources (Smith 1982). Therefore, a species that uses a wide range of trophic resources in a similar proportion will show a high niche breadth and, consequently, will be regarded as a generalist for studied resources (Symondson et al. 2002). On the contrary, a species that uses a high proportion of a narrow range of resources will be regarded as a specialist (Shipley et al. 2009).

Rodríguez & Delibes (1992) were the last authors who reported an Iberian Lynx population in the province of Madrid before Cruz et al. (2019). The territorial and solitary behaviour of the Iberian Lynx (San Miguel 2006; Calzada et al. 2007; Martín et al. 2007) results in a lowdensity spatial organization that makes it extremely difficult to find and track (Alfaya et al. 2019). The central Spanish population was already small in the early 1990s (Rodríguez & Delibes 1992), remained elusive and was not considered in conservation programs initiated in 2002 (Rodríguez & Calzada 2015) that lead to the recovery of the population in southern Spain (Simón 2018).

Different studies carried out in Doñana National Park and in Sierra Morena showed that the European Rabbit is its main prey, being present in 70-99% of analysed samples (Delibes 1980; Beltrán & Delibes 1991; Palomares et al. 2001; Gil-Sánchez et al. 2006). The Iberian Lynx, however, also consumes other prey species in lower proportions, but their relative importance increases when the availability of Rabbits decreases (Beltrán et al. 1985; Beltrán & Delibes 1991). Therefore, Iberian Lynxes also prey on small mammals, e.g., Wood Mouse Apodemus sylvaticus and Garden Dormouse Eliomys quercinus (Aymerich 1982; Gil-Sánchez et al. 2006), wild ungulates like Red Deer Cervus elaphus, Fallow Deer Dama dama (Delibes 1980; Beltrán et al. 1985; Beltrán & Delibes 1991; Gil-Sánchez et al. 2006), European Mouflon Ovis orientalis musimon (Gil-Sánchez et al. 2006), and birds such as Red-legged Partridge Alectoris rufa, Mallard Anas platyrhynchos and Eurasian Magpie Pica pica (Delibes 1980; Aymerich 1982; Beltrán & Delibes 1991; Gil-Sánchez et al. 2006).

In this article, we report the diet composition of Iberian Lynx, based on analysis of scat collected in a study area in central Spain. We discuss the trophic niche breadth of this population in the light of research conducted on the species' diet in southern Spain.

STUDY AREA

The research was performed in the western region of the province of Madrid (Figure 1), which is delimited by boundaries with the community of Castilla–León in the north and northwest, the community of Castilla–La Mancha in the south, and the Manzanares River basin in the east. The study area ranges in elevation from 440 to 2,320 m. It represents three main landscape regions: (i) the Guadarrama Mountains, a mountainous granitic zone, (ii) the foothills with a gradient of siliceous sand and soft slopes, and (iii) the depression, a terrain characterised by interfluvial hills (Rivas-Martínez 1982; Zabía & del Olmo 2007).

The meso-Mediterranean zone is the dominant bioclimatic belt within the study area, but the oro- and supra-Mediterranean zones are also present in the Guadarrama Mountains (Rivas-Martínez 1982). The main climatic features of the study area are the seasonal variation in temperature between -8°C and 44°C, summer drought and irregular precipitation ranging from 400 to 2,000 mm per year (Zabía & del Olmo 2007).

The landscape in the study area is a mosaic of pastures with scrub and Holm Oak *Quercus ilex* groves interspersed with villages and patches of agricultural land (Schmitz et al. 2007; Image 1). Local people use pastures traditionally during the summer for grazing transhumant cattle, periodically perform selective logging in the forests and clean the understorey (Arnaiz-Schmitz et al. 2018).

MATERIAL AND METHODS

Sample collection

Evidence of the presence of Iberian Lynxes within the study area was collected between January 2015 and May 2018. We designed 21 transects of 7km each that were combed by at least two researchers. We searched for scat on foot along pathways and firebreaks, since both Iberian Lynx and European Wildcat *Felis silvestris* usually move along such linear structures (Lozano et al. 2013; Garrote et al. 2014). Sometimes, we also combed other less regular landscape features such as the bases of large rocks, around Rabbit holes and near rivers, where scat was more likely to be found (Martín et al. 2007). Along these transects, we searched for scat that



Image 1. Landscape in the study area in the province of Madrid.

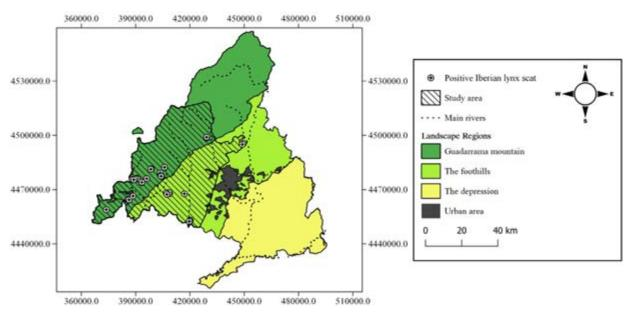


Figure 1. Study area within the province of Madrid with main rivers, landscape regions and locations, where scat of Iberian Lynx was found.

is morphologically compatible with scat of the Iberian Lynx. This ranges in length from 5cm to 9cm and in width from 1.5cm to 2cm, and is divided into several fragments (Rodríguez 1993). It ranges in colour from ash-grey to dark-brown, and is entirely covered by a mucous patina when fresh (Iglesias & España 2010).

The probability of an erroneous identification of the scat of Iberian Lynx, however, is high (Boshoff & Kerley 2010, Molinari-Jobin et al. 2012; Garrote & de Ayala 2015). It has been often misidentified due to its similarity with the scat of European Wildcat and Red Fox Vulpes vulpes (Palomares et al. 2002). To reduce this probability as much as possible, we performed a specific genetic identification analysis designed by Cruz et al. (2019). This genetic analysis consists of a double specific nested PCR followed by a primer extension assay addressed to two Iberian Lynx diagnostic single nucleotide polymorphisms (SNPs). The product of the double nested PCR is already specific for the Iberian Lynx since we used the primer DL7F [5'-CTT AAT CGT GCA TTA TAC CTTGT-3'] developed by Palomares et al. (2002), which was aligned to sequences of orthologue carnivores including Eurasian Lynx Lynx lynx, Canada Lynx L. canadensis, European Wildcat, and Domestic Cat Felis catus in order to select diagnostic positions. Then we identified two SNPs specific of the Iberian Lynx. These SNPs were marked with fluorescence and detected through a capillary electrophoresis. This method of analysis provides an increase of sensitivity and straightforward verification of the belonging species through the diagnostic SNPs, being strongly protected against false positive results. For further details see Cruz et al. (2019).

Content analysis

Subsequent to positive genetic identification of scat samples as belonging to the Iberian Lynx, we analysed the contents of these samples. We used a stereomicroscope to identify and remove remains of consumed prey like broken bones, teeth, feathers, and hair. Teeth and bone remains were identified with a stereomicroscope, while feathers and hair required the use of a 40x microscope. We washed hairs, first with distilled water and detergent, and then with 70% alcohol as described in Teerink (1991). After drying hairs, we poured a thin layer of transparent nail varnish over a slide and let it dry for 30 seconds. Then we put each hair on the slide for 30 minutes and covered it with a cover glass. That way, we obtained a hair cuticle mould with a scale pattern showing a certain, although limited, taxonomic value (Short 1978).

Removed remains were identified up to the family level, except those belonging to Wild Boar *Sus scrofa*, because of their easy identification. We identified hair using Teerink (1991) and Valente et al. (2015), teeth using Dueñas et al. (1985), and feathers using Dove & Koch (2011).

Diet composition

Hutchinson (1957) defined the niche as an n-dimensional hypervolume where distribution of environmental variables and/or factors would allow a certain species to exist indefinitely. This approach provides a quantitative perspective of the niche concept and, therefore, established the conceptual basis for the performance of studies in many different fields of ecology (Smith 1982). We defined the trophic niche as the n-dimensional hypervolume, n being the number of prey types consumed by the target species, constrained by used trophic resources that would allow the species to exist indefinitely.

For diet description we grouped consumed prey into four categories: birds, lagomorphs, small mammals and ungulates. We calculated the frequency of occurrence (FO) for each category regarding total analysed scat samples, and also the niche breadth using Levins Index (Levins 1968):

$B = 1/(\sum [p_i^2])$

where p_i is the proportion of occurrence of the prey category i, regarding the total consumed prey. To compare this with other populations, we used the standardisation suggested by Colwell & Futuyma (1971),

$$B_{stand} = (B-1)/(n-1)$$

where n is the number of prey categories consumed. This index shows the degree of specialisation of a certain species; a value close to 0 is indicative of a specialist predator, while a generalist predator shows values close to 1 (Colwell & Futuyma 1971).

Both FO and B_{stand} calculated from analysed scat samples were compared with prior knowledge of the trophic ecology of the Iberian Lynx. For that, we selected four relevant studies as a comparative reference (Table 1), and regrouped their results to our four prey types. This was not possible in regard to the study by Fedriani et al. (1999) who used a broad classification of prey items, e.g., other vertebrates, referring to all non-lagomorph vertebrates. Therefore, we calculated the FO of each prey category and B_{stand} for all four reference studies, and compared results with those obtained in our study area.

We compared the trophic niche of the Iberian Lynx population in the province of Madrid (M) with that described in prior studies (A). For the latter, we

Table 1. Previous studies used as comparative references, with authors, sample size (n), sample periods (years), studied population and niche breadth (B_{stand}) of respective populations.

Authors	n	Years	Population	B _{stand}
Delibes 1980	1573	1973–1976	Doñana- Aljarafe	0.060
Beltrán & Delibes 1991	209	1983–1984	Doñana- Aljarafe	0.279
Palomares 2001	1171	1993–1996	Doñana- Aljarafe	0.005
Gil-Sánchez et al. 2006	360	2001–2002	Andújar- Cardeña	0.035

calculated the average FO of each prey category in the reference studies. Then we used the index formulated by Schoener (1970) for calculating the niche overlap between both populations, M and A:

$$C = 1 - \frac{1}{2} \sum |p_{iM} - p_{iA}|$$

where p_{iM} is the proportion of occurrence of the category i within population M, and p_{iA} is the same but within population A. C takes a minimum value of 0 when there is no overlap, and a maximum of 1 when the proportions of consumed resources are the same in both populations.

Lastly, we compared FO and B_{stand} obtained in the province of Madrid between the two periods when samples were collected, i.e., spring–summer and autumn–winter. We used Fisher's exact test, which is suitable for small sampling sizes.

RESULTS

Between January 2015 and May 2018, we collected 98 scat samples along 21 transects that were each combed twice, once in spring–summer from May to July and once in autumn–winter from October to February. Through genetic analysis we identified 46 of these samples positively as belonging to Iberian Lynx, with 31 collected in the spring–summer season and 15 collected in the autumn–winter season. As our genetic method allows only for identifying scat of Iberian Lynx, we did not attempt to identify the remaining 52 scat samples to other species.

The content analysis of the 46 scat samples revealed an overall niche breadth B_{stand} of 0.36, with small mammals constituting the majority of prey categories. Fisher's exact test shows the existence of marginally non-significant (p = 0.07) differences in diet composition between both seasons of the year considered (Figure 2). Details are provided in Table 2.

DISCUSSION

The B_{stand} (0.36) calculated for the population in our study area shows the specialist character of the Iberian Lynx. However, this value is higher than those obtained for comparative reference studies in Table 1. Furthermore, the obtained C value of 0.49 shows the trophic niche shift of this population, with regard to that known so far. Figure 3 shows that the trophic niche of the Iberian Lynxes within the study area is directed towards predation on small mammals.

The Iberian Lynx is regarded as a trophic specialist, strictly dependent of the European Rabbit (Delibes 1980; Aymerich 1982; Beltrán et al. 1985; Beltrán & Delibes 1991; Calzada & Palomares 1996; Palomares

Table 2. Frequency of occurrence (FO) of prey categories in scat samples of Iberian Lynx (n=46) collected in the study area between January 2015 and May 2018.

Prey category	FO in spring- summer	FO in autumn– winter	Total FO	
Small mammals	50%	40%	54%	
Lagomorphs	26.31%	53.33%	39%	
Birds	21.05%	0%	17%	
Ungulates	2.63%	6.67%	4%	

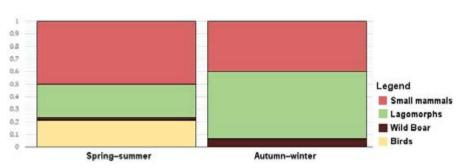
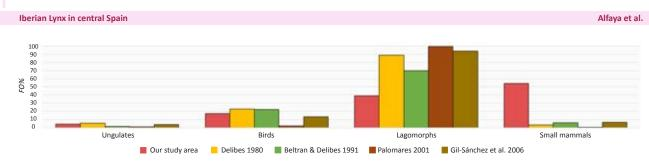
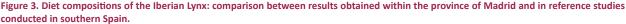


Figure 2. Bar graph showing the frequency of occurrence (FO) of each prey category within analysed scat samples collected in the two seasons.





et al. 2001; Ferrer & Negro 2004; Gil-Sánchez et al. 2006). There are such strong links between these two species that the collapse of Rabbit populations can even inhibit the reproductive capability of the Iberian Lynx which has been interpreted as its 'inability' to switch its main prey (Ferreras et al. 2011). In this research, we compared niche breadth and overlap between a potential population in the central Iberian peninsula and prior knowledge obtained from southern populations. Our results show differences in comparison with those obtained from the four studies used as a comparative reference (Fig. 3). Therefore, our study is the first record in which lagomorphs are not the main prey, showing a 30% lower FO than in the lowest record so far (70%, Beltrán & Delibes 1991). On the contrary, the FO of small mammals is clearly over-represented (47.5% higher) in comparison with prior studies.

A similar pattern than the one observed here was already recorded in Delibes et al. (1975). In this study carried out in the provinces of Cáceres and Salamanca (closer to our study area than to southern populations), the recorded FO for Rabbits was 56.5% while the small mammals and birds occur in the 27% and 12% of samples, respectively. These results, although still different to ours, show a pattern of Iberian Lynxes farther inland feeding on alternative prey other than Rabbits more frequently.

Rabbit distribution within our study area shows clear differences between main landscape regions. The population in the north is naturally fragmented, most likely because of the patchy distribution of suitable habitat (Virgós et al. 2003). In the south, Rabbits are widespread (Blanco & Villafuerte 1993) due to the existence of a high density of boundaries between croplands and scrublands (Calvete et al. 2004) where they find a suitable combination of trophic resources and shelter (Tapia et al. 2014). As far as we know there is no more actualized information about new population trends, but the described spatial arrangement coincides with our field observations throughout the sampling period.

The observed pattern in our study area could be a response to: (i) Iberian Lynx adaptation that shows a different trophic behaviour in different environments. Note that 65% of the Iberian Lynx scat samples analysed were collected in the landscape region of the Guadarrama Mountains, where Rabbit distribution is patchy. This could lead to the exploration of different trophic niches in areas where Rabbit abundance is lower. A similar pattern was obtained by Sáez-Gómez et al. (2018) and Nájera et al. (2019), who recorded Iberian Lynxes preying on Red-necked Nightjar Caprimulgus ruficollis eggs and Domestic Cats, respectively, as a response to the decline of Rabbit abundance; (ii) an uncertain proportion of our Iberian Lynx scat samples could come from juvenile individuals, whose habitat requirements are less restrictive than those of resident individuals (Gastón et al. 2016). Therefore, trophic plasticity could be wider too, which would add some noise to our results; and (iii) overestimations of the FO of small species might have been obtained (Torres et al. 2015). These have more hair and other indigestible matter per unit of body mass, which can cause their occurrence in a higher number of scat samples per unit of consumed mass (Floyd et al. 1978). Despite this, earlier studies on the trophic ecology of the Iberian Lynx did not suggest evidence of overrepresentation of small prey (Delibes 1980; Aymerich 1982; Beltrán et al. 1985; Beltrán & Delibes 1991; Calzada & Palomares 1996; Palomares et al. 2001; Ferrer & Negro 2004; Gil-Sánchez et al. 2006). Therefore results are still comparable.

The observed seasonal variation in the diet of the lberian Lynx in our study area corroborates results of previous studies on the species (Delibes 1977; Beltrán & Delibes 1991; Gil-Sánchez et al. 2006) as well as on the Eurasian Lynx (Krofel et al. 2011). Lagomorph predation resulted in a 27% lower value during the spring–summer period, while small mammals consumed showed a 10% increase in comparison with the autumn–winter period. Bird predation was only recorded in spring–summer (FO = 21%). B_{stand} also shows differences between both

Iberian Lynx in central Spain

seasons, being higher in spring–summer (0.58) than in autumn–winter (0.41). Therefore, during the cold season of the year, the Iberian Lynx consumes a lower variety of trophic resources, whilst this pattern changes in the warm season.

This could be motivated by two facts that are likely to produce a synergic effect: (i) during autumn-winter, when high precipitation and low temperature occur, the daily activity of prey is reduced, being less available for Iberian Lynxes (Beltrán & Delibes 1994). On the other hand, during the spring-summer season, climatic conditions are less adverse, which allows for an increase in daily activity and, therefore, higher availability of different prey species; (ii) the Rabbit reproduction period begins in October-November and can last until June–July, depending on environmental conditions. This produces a maximum peak of abundance just before summer. Then Rabbits become the most abundant prey and, as a consequence, predators apply the highest pressure to a single trophic resource. Moreover, Rabbits do not reproduce during summer (Soriguer & Palacios 1994). Therefore, a quick and deep decrease of Rabbits occurs, forcing Iberian Lynxes to prey on alternative trophic resources (Delibes 1980) for the rest of the summer.

Our results reinforce the key role that lagomorphs play in the diet of the Iberian Lynx. This category is the most frequent prey when diversity of available prey is lower. Here, however, we provide evidence for a lower trophic dependence of the Iberian Lynx on lagomorphs than in the areas of Doñana-Aljarafe and Andújar-Cardeña. In our study area, the Iberian Lynx shows its adaptive capacity, adopting a relatively generalist strategy when trophic diversity is high, and a more specialist strategy when diversity is low. Despite this, the low number of samples collected in autumnwinter season (n=15) must be taken into account and, therefore, the pattern showed here may change with a larger dataset.

Knowledge of predator-prey relationships is fundamental for the adequate design and implementation of species conservation plans (Popp et al. 2018). Therefore, the results of our research provides base line information for designing conservation actions for the Iberian Lynx in central Spain. We show that the Iberian Lynx is capable to adapt to a wider prey spectrum than previously assumed by Ferrer & Negro (2004) and Ferreras et al. (2011). Based on the described pattern, we think that Iberian Lynxes can profit from an increase in prey diversity provided in enrichment programmes carried out at captive breeding centres (Rivas et al.

2016). Familiarising them with a broader prey diversity may enhance the ability of reintroduced individuals to colonise and survive in new territories.

Future research efforts on the trophic ecology of the Iberian Lynx should focus on increasing the number of scat samples for analysis of diet composition, but also on prey availability and the estimation of 'real' proportion each prey species contributes to the diet by means of correction factors, as suggested by Wachter et al. (2012) and Klare et al. (2011). This will provide more reliable information about the trophic needs of the Iberian Lynx.

REFERENCES

- Alfaya, P., J.G. Casanovas, J. Lobón-Rovira, B. Matallanas, A. Cruz, P. Arana & G. Alonso (2019). Using MaxEnt algorithm to assess habitat suitability of a potential Iberian Lynx population in central Iberian Peninsula. *Community Ecology* 20(3): 266–267. https://doi. org/10.1556/168.2019.20.3.7
- Araujo, M.S., D.I. Bolnick & C.A. Layman (2011). The ecological causes of individual specialisation. *Ecology Letters* 14: 948–958. https://doi. org/10.1111/j.1461-0248.2011.01662.x
- Arnaiz-Schmitz, C., P. Díaz, D. Ruiz-Labourdette, C. Herrero-Jáuregui, M. Molina, C. Montes, F.D. Pineda & M.F. Schmitz (2018). Modelling of socio-ecological connectivity. The rural-urban network in the surroundings of Madrid (Central Spain). *Urban Ecosystems* 21: 1199– 1212. https://doi.org/10.1007/s11252-018-0797-z
- Aymerich, M. (1982). Étude comparative des régimes alimentaires du Lynx Pardelle (Lynx pardina) et du Chat Sauvage (Felis sylvestris). Mammalia 46(4): 515–521. https://doi.org/10.1515/ mamm.1982.46.4.515
- Beltrán, J.F. & M. Delibes (1991). Ecología trófica del Lince Ibérico en Doñana durante un periodo seco. Doñana Acta Vertebrata 18(1): 113–122.
- Beltrán, J.F. & M. Delibes (1994). Environmental determinants of circadian activity of free-ranging Iberian Lynxes. *Journal of Mammalogy* 75(2): 382–393.
- Beltrán, J.F., C.S. José, M. Delibes & F. Braza (1985). An analysis of the Iberian Lynx predation upon Fallow Deer in the Coto Donana, SW Spain, pp. 961–967. In: Crombrugghe, S. (ed.). Transactions of XVIIth Congress of the International Union of Game Biologists. Ministry of Agriculture, Agricultural Research Administration Brussels, 1155pp.
- Blanco, J.C. & R. Villafuerte (1993). Factores ecológicos que influyen sobre las poblaciones de Conejos. Incidencia de la enfermedad hemorrágica. Internal Technical Report Empresa de Transformación Agraria S.A.: 1–122.
- Bolnick, D.I., R. Svanbäck, J.A. Fordyce, L.H. Yang, J.M. Davis, C.D. Hulsey & M.L. Forister (2003). The ecology of individuals: incidence and implications of individual specialisation. *The American Naturalist* 161(1): 1–28.
- Boshoff, A.F. & G.I. Kerley (2010). Historical mammal distribution data: How reliable are written records? *South African Journal of Science* 106(1–2): 26–33.
- Cabezas-Díaz, S., J. Lozano & E. Virgós (2009). The decline of the wild Rabbit (Oryctolagus cuniculus) and the Iberian Lynx (Lynx pardinus) in Spain: redirecting conservation efforts, pp. 283–310. In: Aranoff, J.B. (ed.). Handbook of Nature Conservation: Global, Environmental and Economic Issues. Nova Science Publishers, New York, 479pp.
- Calvete, C., R. Estrada, E. Angulo & S. Cabezas-Ruiz (2004). Habitat factors related to wild Rabbit conservation in an agricultural landscape. *Landscape Ecology* 19: 531–542. https://doi.org/10.1023/ B:LAND.0000036139.04466.06

- Calzada, J. & F. Palomares (1996). Frecuencia de aparición de diferentes restos de conejo en excrementos de Lince y Zorro. Doñana Acta Vertebrata 23(2): 243–252.
- Calzada, J., P. Muñoz, A. Sánchez, M.J. Palacios, C. Dávila, M.A. Simón, R. Cadenas, A. Leiva, S. Saldaña, F. Jiménez, R. Carbonell, J.I. Molina, A. Aranda, I. Mosqueda, L. Prada, L.M. González, B. Heredia, M. Aymerich, F.G. Domínguez, M. Delibes, F. Palomares, J.A. Godoy, A. Píriz, J. Calzada, A. Vargas, F. Martínez, J.N. Guzmán, S. Centenera, P. Garzón & J.L. González (2007). Estrategia para la Conservación del Lince Ibérico (Lynx pardinus). Comisión Nacional de Protección de la Naturaleza, Madrid, 44pp.
- Carro, F., M. Ortega & C. Soriguer (2019). Is restocking a useful tool for increasing Rabbit densities? *Global Ecology and Conservation* 17: e00560. https://doi.org/10.1016/j.gecco.2019.e00560
- Colwell, R.K. & D.J. Futuyma (1971). On the measurement of niche breadth and overlap. *Ecology* 52(4): 567–576.
- Costa, G.C., D.O. Mesquita, G.R. Colli & L.J. Vitt (2008). Niche expansion and niche variation hypothesis: does the degree of individual variation increase in depauperate assemblages? *The American Naturalist* 172(6): 868–877.
- Cruz, A., B. Matallanas, J. Lobón-Rovira, J.G. Casanovas, G. Alonso & P. Arana (2019). Double specific nested PCR and diagnostic SNP assay for species identification in lynx fecal critical samples. *Conservation Genetics Resources* 11(2): 173–175. https://doi. org/10.1007/s12686-018-0993-4
- **Delibes, M. (1977).** Ecología y comportamiento alimenticio de *Lynx pardina* (Temminck 1824) en el coto de Doñana. PhD Thesis. Universidad Autónoma de Madrid, Madrid.
- Delibes, M. (1980). Feeding Ecology of the Spanish Lynx in the Coto Doñana. *Acta Theriologica* 25(24): 309–324.
- Delibes, M., F. Palacios, J. Garzónz & J. Castroviejo (1975). Notes sur l'alimentation et la biologie du Lynx Pardelle (*Lynx pardina* Temminck, 1824) en Espagne. *Mammalia* 39: 387–393.
- Dove, C.J. & S.L. Koch (2011). Microscopy of feathers: a practical guide for forensic feather identification. *The Microscope* 59(2): 51–71.
- Fedriani, J.M, F. Palomares & M. Delibes (1999). Niche relations among three sympatric Mediterranean carnivores. *Oecologia* 121(1): 138–148. https://doi.org/10.1007/s004420050915
- Ferrer, M. & J.J. Negro (2004). The enar extinction of two large European predators: super specialists pay a price. *Conservation Biology* 18(2): 344–349. https://doi.org/10.1111/j.1523-1739.2004.00096.x
- Ferreras, P., A. Travaini, S.C. Zapata & M. Delibes (2011). Short-term responses of mammalian carnivores to a sudden collapse of Rabbits in Mediterranean Spain. *Basic and Applied Ecology* 12(2): 116–124. https://doi.org/10.1016/j.baae.2011.01.005
- Garrote, G. & R.P. de Ayala (2015). Assessing unverified observation data used for estimating Iberian Lynx distribution. *European Journal* of Wildlife Research 61(5): 801–806. https://doi.org/10.1007/ s10344-015-0941-5
- Garrote, G., R.P. de Ayala & J.L. Tellería (2014). A comparison of scat counts and camera-trapping as means of assessing Iberian Lynx abundance. *European Journal of Wildlife Research* 60(6): 885–889. https://doi.org/10.1007/s10344-014-0855-7
- Gastón, A., S. Blázque-Cabrera, G. Garrote, M.C. Mateo-Sánchez, P. Beier, M.A. Simón & S. Saura (2016). Response to agriculture by a woodland species depends on cover type and behavioural state: insights from resident and dispersal Iberian Lynx. *Journal of Applied Ecology* 53 (3): 814–824. https://doi.org/10.1111/1365-2664.12629
- Gil-Sánchez, J.M., E. Ballesteros-Duperón & J.F. Bueno-Segura (2006). Feeding ecology of the Iberian Lynx Lynx pardinus in eastern Sierra Morena (southern Spain). Acta Theriologica 51(1): 85–90. https:// doi.org/10.1007/BF03192659
- Guzmán, J.N., F.J. García, G. Garrote, R. Pérez & C. Iglesias (2004). Capítulo VI. Sínteis y Discusión, pp. 133–138. In: El Lince Ibérico (Lynx pardinus) en España y Portugal. Censo-diagnóstico de sus poblaciones. Dirección General para la Biodiversidad, Madrid, 174pp.
- Hutchinson, G.E. (1957). Concluding remarks. Cold Spring Quantitative Biology 22: 415–427.

- Iglesias, A. & A.J. España (eds.) (2010). Rastros y huellas de carnívoros ibéricos. Ediciones Jaguar, Spain, 350pp.
- Klare, U., J.F. Kamler & D.W. Macdonald (2011). A comparison and critique of different scat-analysis methods for determining carnivore diet. *Mammal Review* 41(4): 294–312. https://doi.org/10.1111/ i.1365-2907.2011.00183.x
- Krofel, M., D. Huber & M. Kos (2011). Diet of the Eurasian Lynx Lynx lynx in the northern Dinaric Mountains (Slovenia and Croatia). Acta Theriologica 56: 315–322. https://doi.org/10.1007/s13364-011-0032-2
- Levins, R. (1968). Evolution in Changing Environments. Princeton University Press, Princeton, 120pp.
- Lozano, J., E. Virgós & S. Cabezas-Díaz (2013). Monitoring European Wildcat *Felis silvestris* populations using scat surveys in central Spain: are population trends related to wild Rabbit dynamics or to landscape features? *Zoological Studies* 52: 16. https://doi. org/10.1186/1810-522X-52-16
- Martín, J., R. Grande, A. Hernando, J. Garzón, J. Eliseo, J. Echegaray, P. García-Buendía, J.G. González-Vázquez, A. Gutierrez, J.A. Manzanedo, F.M. de Lecea, J. Moro, J. Porras, J. Nicolás & J.C. Zamarreño (2007). Prospección del Lince Ibérico en los montes del centro de España. Fundación Abertis, Cantabria, 26pp.
- Molinari-Jobin, A., M. Kéry, E. Marboutin, P. Molinari, I. Koren, C. Fuxjäger, C. Breitenmoser-Würsten, S. Wölfl, M. Fasel, I. Kos, M. Wölfl & U. Breitenmoser (2012). Monitoring in the presence of species misidentification: the case of the Eurasian Lynx in the Alps. *Animal Conservation* 15(3): 266–273. https://doi.org/10.1111/ j.1469-1795.2011.00511.x
- Nájera, F., S. Sánchez-Cuerda, G. López, T. del Rey-Wamba, C. Rueda,
 N. Vallverdú-Coll, J. Panadero, M.J. Palacios, J.V. López-Vao &
 J. Jiménez (2019). Lynx eats cat: disease risk assessment during an Iberian Lynx intraguild predation. *European Journal of Wildlife Research* 64: 39. https://doi.org/10.1007/s10344-019-1275-5
- Palomares, F., M. Delibes, E. Revilla, J. Calzada & J.M. Fedriani (2001). Spatial ecology of Iberian Lynx and abundance of European Rabbits in southwestern Spain. *Wildlife Monographs* 148: 1–36.
- Palomares, F., J.A. Godoy, A. Píriz & S.J. O'Brien (2002). Faecal genetic analysis to determine the presence and distribution of elusive carnivores: design and feasibility for the Iberian Lynx. *Molecular Ecology* 11(10): 2171–2182. https://doi.org/10.1046/j.1365-294X.2002.01608.x
- Popp, J.N., J. Hamr, J.L. Larkin & F.F. Mallory (2018). Black Bear (Ursus americanus) and Wolf (Canis spp.) summer diet composition and ungulate prey selectivity in Ontario, Canada. Mammal Research 63: 433–441. https://doi.org/10.1007/s13364-018-0368-y
- Rivas, A., J. Boixader, A. Vargas, M.J. Pérez, R. Serra, V. Asensio, I., Sánchez, V. Lobato, A. Vázquez, A.J. Pardo, J.M. Chaparro, L. Penabad, J. Reeves, O.M. Jiménez, C. Ferreira, J. Yerga, N. Gonçalves, A. Azevedo, L. Ferreira, J.L. Mendoza, R. González, J. Martín, A. Mamán, E. Díaz. J. Gañán, R. Canales, C. Rojo, J.M. Aguilar, M.J. Coca, M. Cuadrado, L. Flores, M.A. Quevedo, J. Valkenburg, J. Pechém, M. Moreira, M. Fjaere, T. Costa, T. Lopes, N. Sánchez, V. Requeijão, V. Madeira, A. Grancho, S. Agudo, S. Casado, M.J. Fernández, F.J. Gil, L. González, M. González, J.M. Hebrero, A. López, J. Ramírez, L. Coloma, D. Martín, A.A. Esteban, A. Martínez-Cifuentes, A. Martínez-Martín, A. Flores, S. Ruiz, E. Parra, J. Sánchez, O. Muñoz, J. Bergara, F. Martínez & L. Klink. (2016). Manual de manejo del Lince Ibérico en cautividad. Grupo Asesor de Manejo en Cautividad del Comité de Cría del Lince Ibérico. Programa de Conservación Ex-situ del Lince Ibérico, Jeréz de la Frontera, 248pp.
- Rivas-Martínez, S. (1982). Memoria del mapa de las series de vegetación de la provincia de Madrid. Escala 1:200,000. Servicio Forestal, del Medio Ambiente y Contra Incendios, Diputación de Madrid, 47pp.
- Rodríguez, A. & J. Calzada (2015). *Lynx pardinus*. The IUCN Red List of Threatened Species 2015: e.T12520A50655794. Downloaded on 08 February 2020. https://doi.org/10.2305/IUCN.UK.2015-2.RLTS. T12520A50655794.en

Iberian Lynx in central Spain

- Rodríguez, A. & M. Delibes (1992). Current range and status of the Iberian Lynx *Felis pardina* Temminck, 1824 in Spain. *Biological Conservation* 61(3): 189–196.
- Rodríguez, J.L. (1993). Guía de campo de los mamíferos terrestres de España. Ediciones Omega, Barcelona, 314pp.
- Sáez-Gómez, P., S. Palacios & C. Camacho (2018). Landscape change promotes the emergence of a rare predator-prey interaction. *Food Webs* 15: e00078. https://doi.org/10.1016/j.fooweb.2018.e00078
- San Miguel, A. (Coord.) (2006). Manual para la gestión del hábitat del Lince Ibérico (Lynx pardinus Temminck) y de su presa principal, el Conejo de Monte (Oryctolagus cuniculus L.). 1ª Reimpresión, Fundación CBD-Habitat, Madrid, 263pp.
- Schmitz, M.F., I. de Aranzabal & F.D. Pineda (2007). Spatial analysis of visitor preferences in the outdoor recreational niche of Mediterranean cultural landscapes. *Environmental Conservation* 34(4): 300–312. https://doi.org/10.1017/S0376892907004249
- Schoener, T.W. (1970). Nonsynchronous spatial overlap of lizards in patchy habitats. *Ecology* 51(3): 408–418.
- Shipley, L.A., J.S. Forbey & B.D. Moore (2009). Revisiting the dietary niche: when is a mammal herbivore a specialist? *Integrative and Comparative Biology* 49(3): 274–290. https://doi.org/10.1093/icb/ icp051
- Short, L.H. (1978). Analysis of cuticular scales on hairs using the scanning electron microscope. *Journal of Mammalogy* 59(2): 261– 268.
- Simón, M.A. (2018). Censo de las poblaciones Andaluzas de Lince Ibérico año 2017. Life+ Iberlince, Junta de Andalucía, Sevilla, 11pp.
- Simón, M.A., J.M. Gil-Sánchez, G. Ruiz, G. Garrote, E.B. McCain, L. Fernández, M. López-Parra, E. Rojas, R. Arenas-Rojas, T. del Rey, M. García-Tardío & G. López. (2011). Reverse of the decline of the endangered Iberian Lynx. *Conservation Biology* 26(4): 731–736. https://doi.org/10.1111/j.1523-1739.2012.01871.x
- Smith, E.P. (1982). Niche breadth, resource availability and inference. Ecology 63(6): 1675–1681.
- Soriguer, R.C. & F. Palacios (1994). Los lagomorfos ibéricos: liebres y conejos, pp. 63–82. In: García-Granados, A. & L. de Hierro (eds.). *Curso de Gestión y Ordenación Cinegética*. Colegio Oficial de Biólogos, Granada, 242pp.
- Symondson, W.O.C., K.D. Sunderland & M.H. Greenstone (2002). Can generalist predators be effective biocontrol agents? *Annual Review of Entomology* 47(1): 561–594. https://doi.org/10.1146/annurev. ento.47.091201.145240

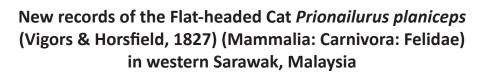
- Tapia, L., J. Domínguez, A. Regos & M. Vidal (2014). Using remote sensing data to model European wild Rabbit (*Oryctolagus cuniculus*) occurrence in a highly fragmented landscape in northwestern Spain. *Acta Theriologica* 59: 289–298. https://doi.org/10.1007/s13364-013-0169-2
- Teerink, B.J. (1991). Hair of west European mammals: Atlas and Identification Key. Cambridge University Press, Cambridge, 224pp.
- Terraube, J. & B. Arroyo (2011). Factors influencing diet variation in generalist predator across its range distribution. *Biodiversity and Conservation* 20: 2111–2131. https://doi.org/10.1007/s10531-011-0077-1
- Torres, R.T., N. Silva, G. Brotas & C. Fonseca (2015). To eat or not to eat? The diet of endangered Iberian Wolf (*Canis lupus signatus*) in a human-dominated landscape in central Portugal. *PLoS ONE* 10 (6): e0129379. https://doi.org/10.1371/journal.pone.0129379
- Valente, A.M., R.G. Rocha, E. Lozano, J.P. Ferreira & C. Fonseca (2015). Atlas dos Pelos dos Mamíferos Terrestres Ibéricos. Ediçoes Afrontamento, Porto, 188pp.
- Valverde, J.A. (1963). Información sobre el Lince Ibérico en España. Boletín técnico, serie cinegética. Spanish Agricultural Ministry, Madrid, 37pp.
- Villafuerte, R. (2007). Oryctolagus cuniculus (Linnaeus, 1758). Ficha Libro Rojo, pp. 487–491. In: Palomo, L.J., J. Gisbert & J.C. Blanco (eds). Atlas y Libro Rojo de los Mamíferos terrestres de España. Dirección General para la Biodiversidad SECEM-SECEMU, Madrid, 588pp.
- Virgós, E., S. Cabezas-Díaz, A. Malo, J. Lozano & D. López-Huertas (2003). Factors shaping European Rabbit abundance in continuous and fragmented populations of central Spain. *Acta Theriologica* 48(1): 113–122. https://doi.org/10.1007/BF03194271
- Wachter, B., A.S. Blanc, J. Melzheimer, O.P. Höner, M. Jago & H. Hofer (2012). An advanced method to assess the diet of free-ranging large carnivores based on scats. *PLoS One* 7: e38066. https://doi. org/10.1371%2Fjournal.pone.0038066
- Zabía, M. & L. del Olmo (2007). Atlas Medio Ambiente de la Comunidad de Madrid. Consejería de Medio Ambiente y Ordenación del Territorio, Madrid, 83pp.



ISSN 0974-7907 (Online) | ISSN 0974-7893 (Print)

DOI: https://doi.org/10.11609/jott.5105.12.2.15238-15243

#5105 | Received 22 May 2019 | Final received 21 January 2020 | Finally accepted 30 January 2020



Jayasilan Mohd-Azlan 100 & Syaza Jailan Thaqifah 200

¹Institute of Biodiversity and Environmental Conservation, Universiti Malaysia Sarawak, 94300 Kota Samarahan, Sarawak, Malaysia. ² Animal Resource Science and Management Program,, Faculty of Resource Science & Technology, Universiti Malaysia Sarawak, 94300 Kota Samarahan, Sarawak, Malaysia.

¹azlan@unimas.my(corresponding author), ²thaqifahjailan@gmail.com

Abstract: The Endangered Flat-headed Cat is threatened due to loss of lowland and wetland habitats. Its elusive nature and low density occurrence make field sampling difficult. Compilation of records from both camera trapping and direct observation can provide important updates to its current distribution in Sarawak. In western Sarawak, the Flat-headed Cat was recorded in Maludam National Park, in Ulu Sebuyau National Park and at Sarawak River, which are the first confirmed records. The Flat-headed Cat appears to inhabit swamp forest in pristine protected areas as well as near human settlements. The conservation of peat swamp forests is crucial for its long-term persistence.

Keywords: Borneo, camera trap, conservation, national park, peat swamp forest.

Abstrak: Kucing Hutan hidup terancam berikutan hilangnya kawasan dataran rendah dan habitat tanah paya. Menyendiri dan sukar difahami serta kepadatan penghunian yang rendah mengakibatkan persampelan lapangan sukar. Pengumpulan rekod-rekod dari perangkap kamera dan pemerhatian secara langsung dapat memberikan maklumat yang penting mengenai penyebaran semasa di dalam Sarawak. Dalam Sarawak barat, Kucing Hutan telah direkodkan di dalam Taman Negara Maludam, di dalam Taman Negara Ulu Sebuyau dan di Sungai Sarawak, yang merupakan rekod buat pertama kalinya. Kucing Hutan dilihat mendiami hutan paya di dalam kawasan terlindung sepenuhnya serta berdekatan dengan penempatan manusia. Pemuliharaan hutan paya gambut amat penting bagi kesejahteraan dan kesinambungannya untuk jangka masa yang panjang.

Editor: Angie Appel, Wild Cat Network, Bad Marienberg, Germany,

Date of publication: 17 February 2020 (online & print)

OPEN ACCESS

• 6

Citation: Mohd-Azlan, J. & S.J. Thagifah (2020). New records of the Flat-headed Cat Priongilurus planiceps (Vigors & Horsfield, 1827) (Mammalia: Carnivora: Felidae) in western Sarawak, Malaysia. Journal of Threatened Taxa 12(2): 15238–15243. https://doi.org/10.11609/jott.5105.12.2.15238-15243

Copyright: © Mohd-Azlan & Thaqifah 2020. Creative Commons Attribution 4.0 International License. JoTT allows unrestricted use, reproduction, and distribution of this article in any medium by providing adequate credit to the author(s) and the source of publication.

Funding: Ministry of Higher Education (MOHE) Malaysia, Sarawak Forestry Corporation, Big Cat Rescue and Dr. Jim Sanderson.

Competing interests: The authors declare no competing interests.

Author details: MOHD-AZLAN JAYASILAN has been conducting research and advocacy activities in the field of biodiversity conservation in Sarawak for over a decade. Current work complements the study on the distribution and ecology of carnivores in Sarawak. THAQIFAH SYAZA JAILAN undertook master's degree specifically in researching carnivores within totally protected areas in Sarawak. Malaysia.

Author contribution: MAJ and TSJ conceived and designed the study. MAJ and TSJ collected the data, analysed and wrote the manuscript. Both authors read and approved the final manuscript.

Acknowledgements: We would like to express gratitude to Animal Resource Science and Management, Institute of Biodiversity and Environmental Conservation, Faculty of Resource Science and Technology, Universiti Malaysia Sarawak, Sarawak Forestry Corporation and Sarawak Forest Department for supporting our research in Sarawak. Special thanks are due to Anthony Pine for sharing his valuable findings on the Flat-headed Cat. Camera trapping was supported by the Ministry of Higher Education (MOHE) under Grants [NRGS-1087/2013(01)] and [FRGS/1/2013/STWN10/UNIMAS/02/2], Big Cat Rescue, and Dr. Jim Sanderson. We are indebted to the local communities in Sebuyau especially to Mr. Henry for their assistance during field work. Lastly, we would like to thank three anonymous reviewers and Angie Appel for their valuable comments, which greatly improved our manuscript.



INTRODUCTION

The Flat-headed Cat Prionailurus planiceps is one of the smallest felids in the world and the least studied of the five cat species in Borneo (Wadey et al. 2014; Wilting et al. 2016). In Malaysia, it was recorded in the lowlands of peninsular Malaysia, and of Sabah and Sarawak on Borneo (Wadey et al. 2014, 2017). It can be considered as a habitat specialist as it has been recorded mostly in lowlands associated with aquatic habitat such as peat swamp forest and riverine forest (Wilting et al. 2015; Phillipps & Phillipps 2016). Sarawak accounts for over 64% of the total peat swamp area in Malaysia, but is faced with the highest level of threat (Hon & Mohd-Azlan 2016). Major threats to the Flat-headed Cat include degradation and destruction of wetlands and lowland forests (Wilting et al. 2015). Hunting Flat-headed Cats for the pet or fur trade has not been recorded in Sarawak.

Limited distribution along with persistent loss of habitat have pushed this species into the IUCN Endangered category and Appendix I of the Convention on International Trade in Endangered Species of Wild Fauna and Flora (Wilting et al. 2015). The paucity of scientific information on its natural history and occurrence in the wild encouraged predictive modelling and predictive studies in Borneo (Wilting et al. 2010, 2016). Nevertheless, a record in a mangrove forest at close proximity to a settlement in Sarawak suggests this species may be able to co-exist with humans in sustainably managed areas (Tisen & Azad 2013).

Previous observations of this species in Sarawak were in two protected areas, namely Loagan Bunut National Park and Maludam National Park (Gumal et al. 2010). A captive individual at Kampung Buntal in North Kuching District was infected with feline pan-leukopenia virus (Tisen & Azad 2013).

Here, we report new observations of the Flat-headed Cat during opportunistic surveys along the Sarawak River near Kota Samarahan, in Maludam National Park and from a camera trapping survey in Ulu Sebuyau National Park.

STUDY AREAS

Ulu Sebuyau National Park (USNP) was gazetted in 2010 with a total size of 182.87km² consisting primarily of peat swamp forest. Adjacent small patches of degraded isolated mangroves and Nipa Palm *Nypa fruticans* forests are heavily utilized by local people for aquaculture, fishing and crabbing. They practise

traditional fishing methods, including the use of baited crab pods targeting Mud Crab *Scylla serrata*. Adjacent to the Batang Lupar River, USNP's many streams host a large population of Saltwater Crocodile *Crocodylus porosus*. USNP is currently not open to the public as it has no infrastructure and is far from human settlements.

The Maludam peat swamp forest encompasses one of the largest peat domes in northern Borneo. Due to the occurrence of species of conservation importance such as Proboscis Monkey Nasalis larvatus, Sarawak Surili Presbytis chrysomelas and hornbills Anthracoceros albirostris, A. malayanus and Buceros rhinoceros, this area was declared a national park by the Sarawak State Government in 2000. The 431.47km² park is divided by a 28-km stretch of the Maludam River that cuts across the park in the southeast-northwest direction. The waters of the Maludam River in the slow-moving, upstream stretches are clear and black in appearance due to tannin, whereas the flow downstream is influenced by tide. The dominant plant species along the riverbanks comprise Pandanus andersonni, several Syzygium species, Hanguana malayana, and the fan palm Licuala petiolulata (Nyanti et al. 2016). Sarawak River comprises a vast network of river branches with complex connections that are often more than 100km apart. The delta is at the South China Sea and experiences saltwater intrusion. The Sarawak River's upstream tributary comprises peat swamp and small patches of riverine forest. Most areas along the river are cultivated, and villages lie scattered along its banks.

MATERIAL AND METHODS

Camera trapping in USNP was carried out between October 2015 and March 2017 using 19 passive infrared camera trap units (Bushnell® Trophy Cam). They were deployed at 19 locations near animal trails at least 500m apart along major rivers and hill ridges both within USNP and in the vicinity of park boundaries (Figure 1). They were mounted 20–30 cm above ground in order to increase the probability of detecting small- to mediumsized mammals. Seven camera traps were mounted very close to streams and in areas with high possibility of flood, indicated by watermarks on tree trunks, 50-115cm above ground to prevent them from flooding and subsequent malfunction. During the sampling period, camera traps were repositioned twice. The time delay between photographs was set to one minute. All cameras were operational 24 hours a day continuously throughout the survey period, except in instances of

Flat-headed Cat in western Sarawak

Mohd-Azlan & Thaqifah

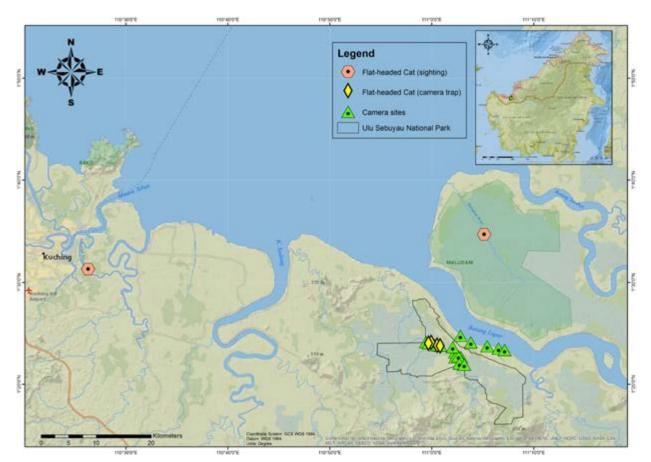


Figure 1. Camera trapping sites in Ulu Sebuyau National Park with locations where Flat-headed Cats were detected.

malfunction. Time and date were recorded for each exposure except during camera malfunction or excessive moisture due to high humidity and condensation. Only active camera trap days were used to calculate the number of camera trap days:

Total camera trap days (TCD) = Σ cd

where c is the active camera operating within a site, and d is the number of days.

The overgrowth of water plants and abandoned logs in the river makes boat travel through several parts of the river difficult (Image 1). Consequently, the planned deployment of camera traps in several areas was not possible.

We used a Garmin GPSMAP 64S unit to determine coordinates (datum WGS84) and elevation of camera trap locations, which ranged from -1m to 13m elevation. The images were sorted by species, camera trap location and independent image. A notionally independent image was defined as the consecutive photographs of different species or the consecutive photographs of individuals of the same species taken an hour apart.

Boat surveys in the Maludam National Park (MNP)

river were carried out in October 2013, and on the Sarawak River in February 2018. During these surveys, photographs were taken with a digital single-lens reflex camera (Canon EOS Rebel T1i).


RESULTS

Camera trapping in USNP resulted in a total of 2,808 days of survey effort with 1,883 independent images obtained in 38 locations. The Flat-headed Cat was recorded at four locations in USNP with a total of seven independent images recorded at -1–13 m above sea level, representing approximately 0.37% of all independent images. All camera traps that photographed a Flat-headed Cat were situated less than 80m from USNP's main river (Image 2). The first Flat-headed Cat was recorded on day 16 and the last on day 198 of the total survey effort. After the camera traps were relocated further inside the forest, the Flat-headed Cat was not photographed again.

During night-time boat surveys, we covered 78km in



Image 1. The overgrowth of water plants and abandoned logs in the main river of Ulu Sebuyau National Park obstruct water transportation. © Thaqifah Syaza Jailan & Mohd-Azlan Jayasilan.



Flat-headed Cat in western Sarawak

Image 2. Flat-headed Cat photographed at (a) Sarawak River, (b) Maludam National Park. © Anthony Pine.

48 hours in MNP and 15km in 16 hours on the Sarawak River. In MNP, a Flat-headed Cat was observed on 3 October 2013 at 06.25h, and at the Sarawak River near Loba Batu Blat on 15 February 2018 at 23.08h (Image 3). At both sites, the cats crouched quietly on the riverbanks, not bothered by the passing boat, thus providing opportunity to photograph them.

Details of records in surveyed sites are provided in Table 1.

DISCUSSION

This study provides the first conclusive evidence that the Flat-headed Cat is present in USNP and MNP, confirming earlier predictive modelling results by Wilting et al. (2010). In addition, the observation of a Flat-headed Cat in the protected peat swamp landscapes asserts the importance of these habitats for the longterm survival of the species. The discovery of the Flatheaded Cat in USNP is a new addition to the species list in this park.

Our records indicate that the Flat-headed Cat is active both by night and day. This corroborates records obtained after sunset in Sumatra, Borneo, and peninsular Malaysia (Bezuijen 2000, 2003; Meijaard et al. 2005; Yasuda et al. 2007; Cheyne et al. 2009; Gumal

Table 1. Records of Flat-headed Cat in Ulu Sebuyau National Park (USNP), Maludam National Park (MNP), and Sarawak River (SR) in Sarawak, Malaysia from 2013 to 2018.

Date and time of records	Coordinates and elevation	Location	Remarks
03.x.2013, 06.25h	1.580°N, 111.084°E; 1m	MNP	Resting on the riverbank
01.xi.2015, 22.07h	1.400⁰N, 110.994ºE; -1m	USNP; *75m	Passing through
30.xi.2015, 19.08h	1.397°N, 111.009°E; 13m	USNP; *37m	Passing through
11.xii.2015, 06.25h	1.402⁰N, 110.999ºE; 3m	USNP; *23m	Passing through
17.iii.2016, 00.36h	1.397°N, 111.009°E; 13m	USNP; *37m	Passing through
23.iv.2016, 02.35h	1.396° N, 111.013° E; 9m	USNP; *40m	Passing through
23.iv.2016, 15.17h	1.397°N, 111.009°E; 13m	USNP; *37m	Passing through
15.ii.2018, 23.08h	1.521⁰N, 110.438ºE; -4m	SR	Resting on the riverbank

*Approximate distance of camera traps from Ulu Sebuyau River.

et al. 2010; Hearn et al. 2010), and by day in Borneo and peninsular Malaysia (Traeholt & Idris 2011; Gardner et al. 2014; Wadey et al. 2014; Baker & Chua 2016). Cheyne et al. (2009) recorded a Flat-headed Cat at approximately 2.5km from the Sabangau River after 622 camera trap nights in the Sabangau peat swamp forest. In our study it took less than 200 days to obtain photographs of the Flat-headed Cat at locations closer to the river. Flatheaded Cats were also observed near waterbodies such as riverbanks, small streams, ponds and lakesides by Yasuda et al. (2007), Mohamed et al. (2009), and Hearn et al. (2010). The observation of the Flat-headed Cat crouching near the river edge suggests that this species maybe adept at hunting aquatic prey species during the low tide when they are easily accessible.

The Fishing Cat *Prionailurus viverrinus* is the only other cat in Asia that has also been observed sitting on the banks of watercourses, apparently lying in wait for aquatic prey (Mukherjee 1989; Malla & Sivakumar 2014; Taylor et al. 2016; Naing Lin & Platt 2019). Detectability may be increased, if camera traps in future surveys are placed closer to such potential hunting grounds of the Flat-headed Cat instead of placing them on forest roads or trails.

The widespread degradation, fragmentation and loss of suitable habitat for the species raise concerns about the long-term persistence of the Flat-headed Cat



Image 3. Camera trap records of Flat-headed Cat in Ulu Sebuyau National Park. © Thaqifah Syaza Jailan & Mohd-Azlan Jayasilan.

in Sarawak. The remaining Flat-headed Cat population in Sarawak is probably small, fragmented and most likely inhabiting areas near increasingly polluted, turgid watercourses (Mohd-Azlan & Das 2016). While its presence in the Sarawak River area is promising news, this area is heavily affected by anthropogenic activities like plantation and infrastructure development. There is a high risk of localised extinction in the short term as a consequence of such anthropogenic pressures and rapid landscape changes. Nonetheless, there is no evidence of widespread hunting of the Flat-headed Cat in Sarawak. If the remaining peat swamp forest of Sarawak are, however, managed sustainably, the long-term viability of Flat-headed Cat populations can possibly be sustained.

The usage of camera trapping in documenting Flatheaded Cat is challenging in peat swamp forests and mangroves. Often, cameras need to be set at sharp angles higher up in trees to avoid inundation in tidal areas or during the monsoon season. This setting may have affected the detection probability because only larger mammals can be detected from such a camera position. Direct observation using a boat survey can be considered as an alternative method in studying the Flat-

Flat-headed Cat in western Sarawak

headed Cat especially in peat swamp forests. Sightings during boat surveys will, however, only be possible near riverbanks. The new records of Flat-headed Cat reported here further supports the conclusion of earlier authors that the conservation of peat swamp forests is crucial for the survival of this cryptic species. More camera trapping surveys and boat surveys in peat swamp forest patches can shed important light on the importance of preserving small fragmented forest patches in a rapidly changing landscape.

REFERENCES

- Baker, N. & M. Chua (2016). Flat-headed Cat Prionailurus planiceps at Panti Forest Reserve, Johor, Peninsular Malaysia. Southeast Asia Vertebrate Records (2016): 3.
- Bezuijen, M. (2003). The Flat-headed Cat in the Merang River region of south Sumatra. Cat News 38: 26–27.
- Bezuijen, M.R. (2000). The occurrence of the Flat-headed Cat *Prionailurus planiceps* in south-east Sumatra. *Oryx* 34(3): 222–226. https://doi.org/10.1046/j.1365-3008.2000.00122.x
- Cheyne, S.M., H. Morrogh-Bernard & D.W. MacDonald (2009). First Flat-headed Cat photo from Sabangau peat-swamp forest, Indonesian Borneo. *Cat News* 51: 18.
- Gardner, P.C., L. Ambu, H. Bernard & B. Goossens (2014). The rare Flat-headed Cat and other felids in Tabin Wildlife Reserve, Sabah, Malaysia. Cat News 61: 37–41.
- Gumal, M., D. Kong, J. Hon, N. Juat & S. Ng (2010). Observations of the Flat-headed Cat from Sarawak, Malaysia. Cat News 52: 12–14.
- Hearn, A.J., J. Ross, B. Goossens, M. Ancrenaz & L. Ambu (2010). Observations of Flat-headed Cat in Sabah, Malaysian Borneo. Cat News 52: 15–16.
- Hon, J. & J. Mohd-Azlan (2016). Peat swamp forest and their conservation importance, pp. 1–16. In: Mohd-Azlan, J. & I. Das (eds.). *Biodiversity of Tropical Peat Swamp Forest of Sarawak*. UNIMAS Publisher, Malaysia, 240pp.
- Malla, G. & K. Sivakumar (2014). The Coringa Mangroves Realm of the Fishing Cat. Sanctuary Asia 34(6): 61–65.
- Meijaard, E., D. Sheil & Daryono (2005). Flat-headed Cat record in east Kalimantan. Cat News 43: 24.
- Mohamed, A., H. Samejima & A. Wilting (2009). Records of five Bornean cat species from Deramakot Forest Reserve in Sabah, Malaysia. Cat News 51: 12–15.
- Mohd-Azlan, J & I. Das (2016). Wildlife conservation in peat swamp forests, pp. 209–227. In: Mohd-Azlan, J. & I. Das (eds.). *Biodiversity* of Tropical Peat Swamp Forest of Sarawak. UNIMAS Publisher, Malaysia, 240pp.
- Mukherjee, S. (1989). Ecological separation of four sympatric carnivores in Keoladeo Ghana National Park, Bharatpur, Rajasthan, India. Saurashtra University, Rajkot, 88pp.

- Naing Lin & S.G. Platt (2019). Recent photographic records of Fishing Cat *Prionailurus viverrinus* (Bennet, 1833) (Carnivora: Felidae) in the Ayeyarwady Delta of Myanmar. *Journal of Threatened Taxa* 11(7): 13910–13914. https://doi.org/10.11609/jot.4795.11.7.13910-13914
- Nyanti, L., M.D. Ella, J. Grinang, T.Y. Ling & H. Khalid (2016). Fish fauna and water quality of blackwater habitats in Maludam National Park, pp. 140–177. In: Mohd-Azlan, J. & I. Das (eds.). *Biodiversity* of Tropical Peat Swamp Forest of Sarawak. UNIMAS Publisher, Malaysia, 240pp.
- Phillipps, Q. & K. Phillipps (2016). Phillipps' Field Guide to the Mammals of Borneo and Their Ecology: Sabah, Sarawak, Brunei, and Kalimantan. John Beaufoy Publishing, United Kingdom, 400pp.
- Taylor, I.R., H.S. Baral, P. Pandey & P. Kaspal (2016). The conservation status of the Fishing Cat *Prionailurus viverrinus* Bennett, 1833 (Carnivora: Felidae) in Koshi Tappu Wildlife Reserve, Nepal. *Journal* of Threatened Taxa 8(1): 8323–8332. https://doi.org/10.11609/ jott.2034.8.1.8323-8332
- Tisen, O.B. & M.A.J.A.G. Azad (2013). Recent record of a Flat-headed Cat from a rural area in Sarawak, Malaysia. Cat News 58: 40–41.
- Traeholt, C. & M. Idris (2011). Diurnal rhythm and feeding preference of Flat-headed Cat, in seminatural conditions. Cat News 55: 14–16.
- Wadey, J., C. Fletcher & A. Campos-Arceiz (2014). First photographic evidence of Flat-headed Cats (*Prionailurus planiceps*) in Pasoh Forest Reserve, Peninsular Malaysia. *Tropical Conservation Science* 7(2): 171–177.
- Wadey, J., M. Ramli, J. Moore, C. Fletcher & A. Campos-Arceiz (2017). Flat-headed Cats, *Prionailurus planiceps* – a literature review of their detection-rate in camera-trap studies and failure to re-detect them in Pasoh Forest Reserve, Malaysia. *Journal of Indonesian Natural History* 4(2): 22–35.
- Wilting, A., A. Cord, A.J. Hearn, D. Hesse, A. Mohamed, C. Traeholdt, S.M. Cheyne, S. Sunarto, J. Mohd-Azlan, J. Ross, A.C. Shapiro, A. Sebastian, S. Dech, C. Breitenmoser, J. Sanderson, J.W. Duckworth & H. Hofer (2010). Modelling the species distribution of Flat-headed Cats (*Prionailurus planiceps*), an endangered south-east Asian small felid. *PLoS ONE* 5(3): e9612. https://doi.org/10.1371/journal. pone.0009612
- Wilting, A., J. Brodie, S. Cheyne, A. Hearn, A. Lynam, J. Mathai, J. McCarthy, E. Meijaard, A. Mohamed, J. Ross, S. Sunarto & C. Traeholt (2015). Prionailurus planiceps. The IUCN Red List of Threatened Species 2015: e.T18148A50662095. Downloaded on 01 May 2019. https://doi.org/10.2305/IUCN.UK.2015-2.RLTS. T18148A50662095.en
- Wilting, A., S.M. Cheyne, A. Mohamed, A.J. Hearn, J. Ross, H. Samejima, R. Boonratana, A.J. Marshall, J.F. Brodie, A. Giordiano, J.A. Eaton, J. Hall, J.D. Pilgrim, M. Heydon, G. Semiadi, E. Meijaard, D.W. Macdonald, C. Breitenmoser-Würsten & S. Kramer-Schadt (2016). Predicted distribution of the Flat-headed Cat *Prionailurus planiceps* (Mammalia: Carnivora: Felidae) on Borneo. *Raffles Bulletin of Zoology* 33: 173–179.
- Yasuda, M., H. Matsubayashi, Rustam, S. Numata, J.R.A. Sukor & S.A. Bakar (2007). Recent cat records by camera traps in Peninsular Malaysia and Borneo. *Cat News* 47: 14–16.



ISSN 0974-7907 (Online) | ISSN 0974-7893 (Print)

DOI: https://doi.org/10.11609/iott.5483.12.2.15244-15250

#5483 | Received 21 October 2019 | Final received 30 December 2019 | Finally accepted 17 January 2020



PLATINUM

• 6

Temporal overlap between two sympatric carnivores in northwestern Peru and southwestern Ecuador

Alvaro García-Olaechea 100 & Cindy M. Hurtado 200

^{1,2} Centro de Investigación Biodiversidad Sostenible, BioS. Av. San Martin 278, Urb, Clarke, Piura, Perú. ² Museo de Historia Natural, Universidad Nacional Mayor de San Marcos, Av. Arenales 1256, Lima 14, Perú. ² Department of Forest Resources Management, University of British Columbia, 2045-2424 Main Mall Vancouver, BC Canada V6T 1Z4. ¹agarolae@yahoo.com, ²cindymeliza@gmail.com (corresponding author)

Abstract: The coexistence of sympatric species is determined by differences in their ecological niche. Thus, for taxonomically and ecologically similar species to coexist, they must segregate in at least one of the three most important dimensions of the ecological niche: space, time or diet. The Pampas Cat Leopardus colocola and the Sechuran Fox Lycalopex sechurae are sympatric species; and they are the most common medium-sized carnivores in the Sechura Desert and in the lowland seasonally dry tropical forest of Peru and Ecuador. We evaluated the activity pattern of both mesocarnivores using camera trapping and temporal overlap analysis in both arid ecosystems. We found a high degree of activity overlap and no statistically significant difference in the activity pattern of both species (Δ = 0.85 with 95% CI = 0.81 - 0.94; W = 0.531, SD = 2, P = 0.767), both being cathemeral. There is, however, a contrasting pattern in the daytime activity of these species in the dry forest. These results suggest that the different diet composition may be the main dimension that is facilitating the coexistence of both mesocarnivores in the arid ecosystems of northern Peru and southern Ecuador.

Keywords: Activity pattern, dry forest, mesocarnivores, Pampas Cat, Sechura Desert, Sechuran Fox.

Resumen: La coexistencia de especies simpátricas es determinada por las diferencias en su nicho ecológico. Por la tanto, para que especies taxonómica y ecológicamente similares coexistan, deben de segregarse en por lo menos una de las tres principales dimensiones del nicho ecológico: espacio, tiempo o dieta. El Gato del Pajonal Leopardus colocola y el Zorro de Sechura Lycalopex sechurae son especies taxonómica y ecológicamente similares que viven en simpatría, siendo los carnívoros de mediano tamaño más comunes del Desierto de Sechura y de las partes bajas del Bosque Tropical Estacionalmente Seco de Perú y Ecuador. Debido a esto, evaluamos los patrones de actividad de ambos mesocarnívoros usando cámaras trampas y análisis de actividad temporal en ambos ecosistemas áridos. Encontramos un alto nivel de superposición de actividad temporal y ninguna diferencia significativa en los patrones de actividad de ambas especies (Δ = 0.85 con 95% CI = 0.81–0.94; W = 0.531, DE = 2, p = 0.7668), siendo las dos especies catemerales. Sin embargo, hay un patrón contrastante en la actividad diurna de estas especies en el bosque seco. Estos resultados sugieren que la diferente dieta de ambas especies puede ser el principal factor que está facilitando la coexistencia de ambos mesocarnívoros en los ecosistemas áridos del norte de Perú y sur de Ecuador.

Editor: Angie Appel, Wild Cat Network, Bad Marienberg, Germany.

Date of publication: 17 January 2020 (online & print)

Citation: García-Olaechea, A. & C.M. Hurtado (2020), Temporal overlap between two sympatric carnivores in northwestern Peru and southwestern Ecuador, Journal of Threatened Taxa 12(2): 15244-15250. https://doi.org/10.11609/jott.5483.12.2.15244-15250

Copyright: © Garcia-Olaechea & Hurtado 2020. Creative Commons Attribution 4.0 International License. JoTT allows unrestricted use, reproduction, and distribution of this article in any medium by providing adequate credit to the author(s) and the source of publication.

Funding: Mohamed bin Zaved Species Conservation Fund. Small Wild Cat Conservation Foundation, and San Diego Zoo Global.

Competing interests: The authors declare no competing interests.

For Author details, Author Contribution, and Acknowledgements see end of this article.



INTRODUCTION

The coexistence of sympatric species is determined by their ecological niche. To facilitate coexistence in the same space, taxonomically similar species need to distinguish themselves by having different diets, habitat use or temporal patterns (Schoener 1974). The temporal pattern is determined by behavioural responses of the species to abiotic pressures and biotic interactions (Beltran & Delibes 1994; Weller & Bennett 2001). Abiotic pressures such as intense temperatures and moonlight, can influence the diel activity of a species. Similarly, activity patterns can be determined by biotic interactions such as predator species synchronizing their activity with their most profitable prey (Monterroso et al. 2013; Marinho et al. 2017), or competing species having a different activity pattern to avoid direct encounters with dominant species (Di Bitetti et al. 2009).

Generally, sympatric mesocarnivores (i.e., mammalian carnivore species situated at an intermediary trophic level that could weigh up to 15kg) are considered competing species. This is because of their similar morphology, body size, and ecosystem function as controllers of prey species (Davies et al. 2007; Prugh et al. 2009). We studied two sympatric mesocarnivores that inhabit the arid ecosystems of Peru and Ecuador, the Pampas Cat *Leopardus colocola* and the Sechuran Fox *Lycalopex sechurae*.

The Pampas Cat is a small wild felid (2-5kg), widely distributed from northern Ecuador to southern Argentina. It occurs at elevations from sea level to 5,704m in a great variety of habitats, such as desert, dry forest, wetlands, savannas, cerrado, and Andean ecosystems like paramo and puna (Silveira 1992; Bagno et al. 2004; Cossíos et al. 2007; García-Olaechea & Hurtado 2018). It is an obligate carnivore, mainly feeding on rodents and birds (Napolitano et al. 2008; Fajardo et al. 2014). In the Cerrado, it is mainly a diurnal species, while in the Andes it is mainly nocturnal and cathemeral (Silveira et al. 2005; Lucherini et al. 2009; Huaranca et al. 2019). The Sechuran Fox is a medium-sized canid (2.5–5kg), distributed only from southern Ecuador to central Peru. It occurs from sea level to 1,800m in the Sechura Desert and the seasonally dry tropical forest of the Tumbesian Region and Marañon Valley (Cossíos 2007; Figueroa et al. 2013). It is an omnivorous species, feeding on different small vertebrates, arthropods, and fruits; and is considered mainly nocturnal (Cossíos 2007).

Given the wide distribution of the Pampas Cat and its variation in temporal activity across different ecosystems, our main objective was to quantify the temporal overlap of the Pampas Cat and a potential competing species, the Sechuran Fox, in the Sechura Desert and seasonally dry tropical forest of northwestern Peru and southwestern Ecuador. These two species are the only carnivores of similar size in the Sechura Desert, and the two most common carnivores in the lowland dry forest (Chávez-Villavicencio et al. 2015; García-Olaechea & Hurtado 2018).

STUDY AREAS

This project was conducted along the southern Ecuadorian and northern Peruvian coastline ecosystems: the Sechura Desert (SD; limited to Peru) and the seasonally dry tropical forest (SDTF; Brack-Egg 1986). Both arid ecosystems are among the Global 200 priority ecoregions for global conservation; the SD is categorized as Vulnerable while the SDTF is considered Critically Endangered (Olson & Dinerstein 2002). We surveyed three SD localities: (a) San Pedro de Vice Mangrove (5.524°S, 80.886°W), (b) Ñapique Lake (5.503°S, 80.704°W), (c) Illescas Reserve Zone (6.079°S, 81.055°W); and three SDTF localities: (d) El Virrey (5.511°S, 79.951°W), (e) Cerros de Amotape National Park (3.963°S, 80.517°W), and (f) La Ceiba Natural Reserve (4.167°S, 80.261°W) (Figure 1). The SD extends from the coast 20-100 km inland to the adjacent dry forest. It is an arid ecoregion almost devoid of vegetation, except for certain riverine areas (Brack-Egg 1986). The annual average temperature varies between 16°C and 24°C, and the average precipitation is lower than 100mm per year (Richer & Ise 2005).

The SDTF stretches over 100–150 km on the western slopes of the Andes and meets the coast of the Pacific Ocean in northern Peru. The climate is hot and dry with an annual average temperature of approximately 24°C, with highs of 40°C during the summer, receiving <200mm of rain per year (Brack-Egg 1986). It has some patches of forest that grows green during the rainy season and is adapted to arid conditions in the dry season (Linares-Palomino et al. 2010).

MATERIALS AND METHODS

Data collection

Between April 2015 and February 2016, we surveyed each locality with 32 camera traps (12 Illuminator Covert DLC and 20 Bushnell Trophy Cam) separated by at least 300m. Each camera trap was positioned on a mammal

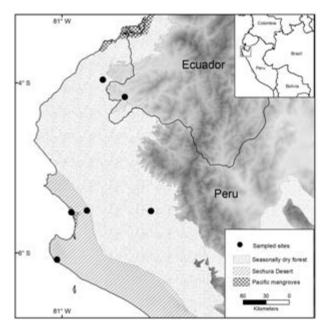


Figure 1. Studied localities in northwestern Peru and southwestern Ecuador, highlighting the Sechura Desert and the seasonally dry tropical forest.

trail or near a water source approximately 30cm above the ground, and set to take three photos per second after each detection. To increase the capture rate, we placed shiny CDs in front of the cameras as a visual attractant (Cove et al. 2014). The sampling effort at each locality varied from 50 to 340 camera trap days.

Data analyses

We consider an independent event when the same species was recorded by the same camera trap within one hour (Marinho et al. 2017). The independent events were classified into three categories: diurnal events recorded between 1h after sunrise and 1h before sunset, nocturnal events between 1h after sunset and 1h before sunrise, and crepuscular events from 1h before to 1h after sunrise and sunset (Lucherini et al. 2009; Foster et al. 2013). We determined the time of sunset and sunrise using the software Moonrise 3.5 (Sidell 2002). We followed Gómez et al. (2005) in classifying both species into five possible categories: diurnal with <10% of independent events at night, nocturnal with >90% of independent events at night, mostly diurnal with 10–30 % of independent events at night, mostly nocturnal with 70-90 % of independent event at night, and cathemeral with 30-70 % of activity during day or night.

To statistically compare the activity patterns of the Pampas Cat and the Sechuran Fox in each ecosystem, we used the non-parametric Mardia-Watson-Wheeler test (Batschelet 1981). Additionally, we used the same test and found no significant differences in the activity patterns of each species in both ecosystems, i.e., the activity pattern of Pampas Cat was the same in the SD and the SDTF (Appendix 1). Thus, we pooled the data from both ecosystems, for an overall activity pattern comparison between the two species.

To estimate the temporal overlap between the Pampas Cat and the Sechuran Fox, we estimated the diel activity pattern using the kernel density analysis with a smoothing parameter of 1.00 (Ridout & Linkie 2009). First, we calculated the overlap estimator of the pooled data, followed by the overlap in each ecosystem. The overlap coefficient (Δ) ranges from 0 (no overlap) to 1 (complete overlap) and uses four estimators, from which two estimators, $\Delta 1$ and $\Delta 4$, are recommended (Ridout & Linkie 2009). The first one is recommended for small samples sizes of <50 events, while the second one is best for large sample sizes of >50 events (Meredith & Ridout 2017). We used the $\Delta 1$ for the overlap in each ecosystem, and the $\Delta 4$ for the pooled overlap for both ecosystems. The precision of the estimators was obtained through 95% confidence intervals from 10,000 bootstrap samples. We followed Monterroso et al. (2014) in defining a low overlap when the Δ was <0.5, moderate when the Δ was between 0.5 and 0.75, and high overlap when the Δ was >0.75. The analyses were done with the Overlap (Meredith & Ridout 2017) and Circular packages (Agostinelli & Lund 2017) in the R software (R Core Team 2015).

RESULTS

We obtained 58 independent events of Pampas Cat (58.6% in the SD and 41.4% in the SDTF) and 373 of Sechuran Fox (78.8% in the SD and 21.2% in the SDTF) in 1,783 camera trap days (Image 1). We also registered seven events of Ocelot *Leopardus pardalis* and two events of Margay *Leopardus wiedii* in Cerros de Amotape National Park of the SDTF. These last two taxonomically and ecologically similar species, however, were not included in the analyses because of the low number of records.

The activity pattern of the Pampas Cat and the Sechuran Fox were both categorized as cathemeral, but with more activity at night than during the day and the crepuscule. Although not significant, the Pampas Cat showed less diurnal activity in the SD than in the SDTF (17.6% vs 41.8%), while for the Sechuran Fox the diurnal activity was similar across both ecosystems (21.4% vs 21.5%) (Figure 2).





Image 1. A Pampas Cat *Leopardus colocola* and a Sechuran Fox *Lycalopex sechurae* in the Sechura Desert. © Peruvian Desert Cat Project.

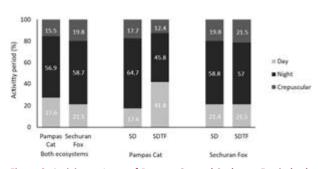


Figure 2. Activity patterns of Pampas Cat and Sechuran Fox in both arid ecosystem of northwestern Peru and southwestern Ecuador: the Sechura Desert (SD) and the seasonally dry tropical forest (SDTF).

The temporal overlap between the activity pattern of the Pampas Cat and the Sechuran Fox in both arid ecosystems was high ($\Delta = 0.85$ with 95% CI = 0.81–0.94) and not statistically different (W = 0.531, SD = 2, P = 0.767). Similarly, the overlap in the Sechura Desert was also high ($\Delta = 0.81$ with 95% CI = 0.76–0.92) and

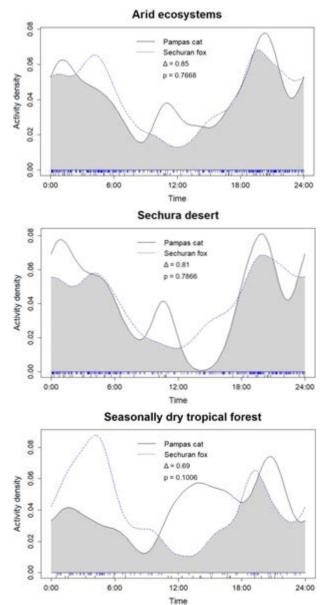


Figure 3. Overlap of diel activity patterns of Pampas Cat *Leopardus* colocola (solid black lines) and Sechuran Fox *Lycalopex sechurae* (dashed blue lines) in a) both arid ecosytems, b) in the Sechura Desert, and c) in the seasonally dry tropical forest. Gray area represents the estimate overlap of both activity patterns (Δ), and p values show the significance.

not statistically different (W = 0.481, SD = 2, P = 0.787). Finally, the temporal overlap between both species in the dry forest was moderate (Δ = 0.69 with 95% CI = 0.53–0.75), but not statistically different (W = 4.592, SD = 2, P = 0.101) (Figure 3).

Garcia-Olaechea & Hurtado

DISCUSSION

Our results are partially consistent with the available literature for both carnivores in other regions of South America. The Pampas Cat in the Brazilian Cerrado is mainly a diurnal species, with some crepuscular and occasional nocturnal activity (Silveira et al. 2005). In three countries in the Andes, however, it is mainly nocturnal (Lucherini et al. 2009), while a recent study in the Bolivian Andes determined that it is cathemeral (Huaranca et al. 2019). Latter study results are consistent with our results, which also found most of the events at night (50%). This overall flexibility of the Pampas Cat's activity pattern can be explained by the different environmental conditions of the studied ecosystems, and because of the different carnivore communities that exerted different coexistence adaptations.

Information about the Sechuran Fox is scarce, as it is an endemic and under-studied species. Asa & Wallace (1990) suggested that in the Sechura Desert it is mostly nocturnal. We found, however, that it is cathemeral in both ecosystems. This discrepancy could be due to different methodologies used. While Asa & Wallace (1990) radio-tracked four individuals (three of them were possibly a family) for five weeks in just one locality (Bayovar, close to Illescas Reserve Zone), we used camera traps for 14 weeks in six different localities. These differences in survey period, area, and equipment allowed us to cover a larger area and record more individuals, thus obtaining a larger data set for a more representative estimate of the population's activity. Additionally, the Sechuran Fox family that showed a more nocturnal activity may have used a different foraging strategy when accompanied by juveniles, or where the density of intraguild conspecifics like the Pampas Cat was low.

The activity overlap of the Pampas Cat and the Sechuran Fox in both arid ecosystems was high, which represents a lack of temporal segregation between these sympatric species. If we focus on the SDTF populations, however, we see a trend of temporal avoidance, and potentially with other carnivores as well. This trend was observed mainly during daytime when the Pampas Cat is more active than the Sechuran Fox. The Pampas Cat's higher activity during the day in the SDTF compared to the SD, may be a consequence of the higher vegetation cover and thus lower temperatures in the SDTF compared to the SD. The greater continuous forest cover facilitates movement to capture prey and hide from predators while avoiding exposure to the intense heat of the desert. Another potential reason for this discrepancy in the activity pattern in the SDTF compared to the SD may be to avoid direct encounters with other potential nocturnal competitor species, e.g., Ocelot and Margay also occur in one of the survey localities of the SDTF (Hurtado & Pacheco 2015).

As the theory of the niche partitioning proposes, a high degree of overlap in one dimension should be associated with a low degree of overlap in at least one other dimension (Macarthur & Levins 1967). We assume that the coexistence of Pampas Cat and Sechuran Fox is facilitated to a higher degree by their different diet compositions than by temporal segregation. While the Pampas Cat is an obligate carnivore, feeding on small vertebrates such as rodents and birds (Napolitano et al. 2008; Fajardo et al. 2014), the Sechuran Fox is an omnivorous species, feeding on fruits like Prosopis pallida, Cordia lutea, Ficus, and Cocoloba ruiziana, and on rodents, ground birds, and lizards (Cossíos 2007; Escribano-Avila 2019). Furthermore, the Sechuran Fox prefers feeding on plants over vertebrate sources (Asa & Wallace 1990; Cossíos 2005). This pattern of coexistence was also found between other feline and canine species in South America, the Geoffroy's Cat Leopardus geoffroyi and the Culpeo Fox Lycalopex culpaeus (Gantchoff & Belant 2016). Latter authors concluded that the different diet compositions have stronger evidence of segregation than activity patterns and occupancy.

Most of the available information on Pampas Cat is from the Andes, where its interaction with the Andean Cat Leopardus jacobita and other high-altitude carnivores has been studied (Walker et al. 2007; Napolitano et al. 2008; Lucherini et al. 2009; Reppucci et al. 2011; Villalba et al. 2012; Huaranca et al. 2019). This is the first time that Pampas Cat ecology has been studied in different arid ecosystems, bringing insights about its coexistence with the endemic Sechuran Fox. Activity patterns of Pampas Cats have neither been studied before in the SD nor in the SDTF, and there is only one publication about the activity patterns of radio-tracked Sechuran Foxes in the SD (Asa & Wallace 1990). Studies of the biology of the carnivore community in the Sechura Desert and in the seasonally dry tropical forests will help understand the needs of these species and serve to develop speciesspecific conservation plans.

REFERENCES

Agostinelli, C. & U. Lund (2017). R package 'circular' Version 0.4-93. Available online at https://cran.r-project.org/web/packages/ circular/circular.pdf, accessed on 11 June 2019.

Temporal overlap between two sympatric carnivores in Peru & Ecuador

- Asa, C.S. & M.P Wallace (1990). Diet and Activity Pattern of the Sechuran Desert Fox (*Dusicyon sechurae*). *Journal of Mammalogy* 71(1): 69–72.
- Bagno, M.A., F.H.G. Rodrigues, M.P. Villalobos, J.C. Dalponte, R.A. Brandão, B. Britto, R. Cunha & A.M.R. Bezerra (2004). Notes on the Natural History and Conservation Status of Pampas Cat, Oncifelis colocolo, in the Brazilian Cerrado. Mammalia 68(1): 75–79. https:// doi.org/10.1515/mamm.2004.011
- Batschelet, E. (1981). Circular Statistics in Biology. Academic Press, New York.
- Beltran, J.F. & M. Delibes (1994). Environmental determinants of circadian activity of free-ranging Iberian Lynxes. *Journal of Mammalogy* 75(2): 382–393.
- Brack-Egg, A. (1986). Las ecoregiones del Perú. Boletín de Lima 44: 57–70.
- Chávez-Villavicencio, C., A. García-Olaechea & L. Casas (2015). Tasa de ocurrencia de Lycalopex sechurae (Canidae, Carnivora) en el Sitio Ramsar Manglares San Pedro De Vice (Piura, Perú): base para monitoreo del impacto por explotación de hidrocarburos. The Biologist 13(1): 1–10.
- Cossíos, D. (2005). Dispersión y variación de la capacidad de germinación de semillas ingeridas por el Zorro Costeño (Lycalopex sechurae) en el Santuario Histórico Bosque de Pómac, Lambayeque. MSc. Thesis. Universidad Nacional Agraria La Molina, Lima, Perú, 48pp.
- Cossíos, D. (2007). Lycalopex sechurae (Carnivora: Canidae). Mammalian Species 42(848): 1–6. https://doi.org/10.1644/848.1
- Cossíos, D., A. Madrid, J. Condori & U. Fajardo (2007). Update on the distribution of the Andean Cat Oreailurus jacobita and the Pampas Cat Lynchailurus colocolo in Peru. Endangered Species Research 3: 313–320. https://doi.org/10.3354/esr00059
- Cove, M., R.M. Spinola, V.L. Jackson & J. Saenz (2014). Camera trapping Ocelots: an evaluation of felid attractants. *Hystrix*, the Italian Journal of Mammalogy 5(2):113–116. https://doi. org/10.4404/hystrix-25.2-9945
- Davies, T.J., S. Meiri, T.G. Barraclough & J.L. Gittleman (2007). Species co-existence and character divergence across carnivores. *Ecology Letters* 10(2): 146–152. https://doi.org/10.1111/j.1461-0248.2006.01005.x
- Di Bitetti, M.S., Y.E. Di Blanco, J.A. Pereira, A. Paviolo & I.J. Pérez (2009). Time partitioning favors the coexistence of sympatric Crab eating Foxes (*Cerdocyon thous*) and Pampas Fox (*Lycalopex gymnocercus*). Journal of Mammalogy 90(2): 479–490.
- Escribano-Avila, G. (2019). Non-specialized frugivores as key seed dispersers in dry disturbed environments: An example with a generalist neotropical mesocarnivore. *Journal of Arid Environments* 167: 18–25. https://doi.org/10.1016/j.jaridenv.2019.04.015
- Fajardo, U., D. Cossíos & V. Pacheco (2014). Dieta de Leopardus colocolo (Carnivora: Felidae) en la Reserva Nacional de Junín, Junín, Perú. Revista Peruana de Biologia 21(1): 61–70. https://doi. org/10.15381/rpb.v21i1.8248
- Figueroa, J., M. Stucchi & R. Rojas-VeraPinto (2013). El Oso Andino (*Tremarctos ornatus*) como especie clave para la conservación del bosque seco del Marañón (Cajamarca - Amazonas, Perú). Cooperación Técnica Alemana (GIZ), Asociación para la Investigación y Conservación de la Biodiversidad (AICB). Lima, Perú, 160 pp.
- Foster, V.C., P. Sarmento, R. Sollmann, N. Tôrres, A.T.A. Jácomo, N. Negrões, C. Fonseca & L. Silveira (2013). Jaguar and Puma activity patterns and predator-prey interactions in four Brazilian biomes. *Biotropica* 45(3): 373–379. https://doi.org/10.1111/btp.12021
- Gantchoff, M.G. & J.L Belant (2016). Patterns of coexistence between two mesocarnivores in northern Patagonia in the presence of invasive hares and anthropogenic disturbance. *Austral Ecology* 41(1): 97–105. https://doi.org/10.1111/aec.12303
- García-Olaechea, A. & C.M. Hurtado (2018). Assessment of the current distribution and human perceptions of the Pampas Cat *Leopardus colocolo* in northern Peru and southern Ecuador. *Oryx* 52(3): 587–590. https://doi.org/10.1017/S003060531700151X
- Gómez, H., R.B. Wallace, G. Ayala & R. Tejada (2005). Dry season

activity periods of some Amazonian mammals. *Studies on Neotropical Fauna and Environment* 40(2): 91–95. https://doi. org/10.1080/01650520500129638

- Huaranca, J.C., M.L. Villalba, N. Negrões, J.E. Jiménez, D.W. Macdonald & L.F. Pacheco (2019). Density and activity patterns of Andean Cat and Pampas Cat (*Leopardus jacobita* and *L. colocolo*) in the Bolivian Altiplano. *Wildlife Research* 47(1): 68–76: https://doi. org/10.1071/WR19053
- Hurtado, C.M. & V. Pacheco (2015). New mammalian records in the Parque Nacional Cerros de Amotape, northwestern Peru. *Revista Peruana de Biología* 44: 77–86. https://doi.org/10.15381/ rpb.v22i1.11124
- Linares-Palomino, R., L.P. Kvist, Z. Aguirre-Mendoza & C. Gonzales-Inca (2010). Diversity and endemism of woody plant species in the Equatorial Pacific seasonally dry forests. *Biodiversity Conservation* 19: 169. https://doi.org/10.1007/s10531-009-9713-4
- Lucherini, M., J.I. Reppucci, R.S. Walker, M.L. Villalba, A. Wurstten, G. Gallardo, A. Iriarte, R. Villalobos & P. Perovic (2009). Activity Pattern Segregation of Carnivores in the High Andes. *Journal of Mammalogy* 90(6): 1404–1409. https://doi.org/10.1644/09-MAMM-A-002R.1
- Macarthur, R. & R. Levins (1967). The limiting similarity, convergence, and divergence of coexisting species. *The American Naturalis* 101(921): 377–385.
- Marinho, P.H., D. Bezerra, M. Antongiovanni, C.R. Fonseca & E.M. Venticinque (2017). Activity patterns of the threatened Northern Tiger Cat *Leopardus tigrinus* and its potential prey in a Brazilian dry tropical forest. *Mammalian Biology* 89: 30–36. https://doi.org/10.1007/s13364-017-0330-4
- Meredith, M. & M. Ridout (2017). Overview of the overlap package. R Project 1–18.
- Monterroso, P., P.C. Alves & P. Ferreras (2013). Catch me if you can: Diel activity patterns of mammalian prey and predators. *Ethology* 119(12): 1044–1056. https://doi.org/10.1111/eth.12156
- Monterroso, P., P.C. Alves & P. Ferreras (2014). Plasticity in circadian activity patterns of mesocarnivores in Southwestern Europe: Implications for species coexistence. *Behavioral Ecology and Sociobiology* 68(9): 1403–1417. https://doi.org/10.1007/s00265-014-1748-1
- Napolitano, C., M. Bennett, W.E. Johnson, S.J. O'Brien, P. A. Marquet, I. Barría, E. Poulin & A. Iriarte (2008). Ecological and biogeographical inferences on two sympatric and enigmatic Andean cat species using genetic identification of faecal samples. *Molecular Ecology* 17(2): 678–690. https://doi.org/10.1111/j.1365-294X.2007.03606.x
- Olson, D.M. & E. Dinerstein (2002). The Global 200: Priority Ecoregions for Global Conservation. *Annals of the Missouri Botanical Garden* 89: 199–224. https://doi.org/10.2307/3298564
- Prugh, L.R., C.J. Stoner, C.W. Epps, W.T. Bean, W.J. Ripple, A.S. Laliberte & J.S. Brashares (2009). The rise of the mesopredator. *BioScience* 59(9): 779–791. https://doi.org/10.1525/bio.2009.59.9.9
- R Core Team (2015). R: a language and environment for statistical computing. R Foundaton for Statistical Computing, Vienna, Austria. Available online at https://www.r-project.org/
- Reppucci, J., B. Gardner & M. Lucherini (2011). Estimating detection and density of the Andean Cat in the high Andes. *Journal of Mammalogy* 92(1): 140–147. https://doi.org/10.1644/10-MAMM-A-053.1
- Richer, M. & R. Ise (2005). Monitoring plant development after El Niño 1997/98 in northwestern Peru. Erdkunde 59: 136–155.
- Ridout, M.S. & M. Linkie (2009). Estimating overlap of daily activity patterns from camera trap data. *Journal of Agricultural, Biological,* and Environmental Statistics 14(3): 322–337. https://doi. org/10.1198/jabes.2009.08038
- Schoener, T.W. (1974). Resource partitioning in ecological communities. Science 185(4145): 27–39. https://doi.org/10.1126/ science.185.4145.27.
- Sidell, B.P. (2002). Moonrise 3.5 (32Bit) Software. https://moonrise. informer.com/3.5/ Electronic version accessed on 09 June 2019.
- Silveira, L. (1992). Notes on the distribution and natural history of the Pampas Cat, *Felis colocolo*, in Brazil. *Mammalia* 3: 17–26.

- Silveira, L., Jácomo, A.T.A. & M. Furtado (2005). Pampas Cat ecology and conservation in the Brazilian grasslands. Project of the Month, Cat Specialist Group. Available online at http://www. catsg.org/ catsgportal/project-o-month/02_webarchive/ grafics/sept2005.pdf, accessed on 25 May 2019.
- Villalba, M., N. Bernal, K. Nowell & D. Macdonald (2012). Distribution of two Andean small cats (*Leopardus jacobita* and *Leopardus colocolo*) in Bolivia and the potential impacts of traditional beliefs on their conservation. *Endangered Species Research* 16(1): 85–94. https://doi.org/10.3354/esr00389
- Walker, R.S., A.J. Novaro, P. Perovic, R. Palacios, E. Donadio, M. Lucherini, M. Pia & M.S. López (2007). Diets of Three Species of Andean Carnivores in High-Altitude Deserts of Argentina. *Journal of Mammalogy* 88(2): 519–525. https://doi.org/10.1644/06-mamm-a-172r.1
- Weller, S.H. & C.L. Bennett (2001). Twenty-four hour activity budgets and patterns of behavior in captive Ocelots (*Leopardus pardalis*). *Applied Animal Behaviour Science* 71(1): 67–79. https://doi. org/10.1016/S0168-1591(00)00169-6

Appendix 1. Mardia-Watson-Wheeler tests between the Sechura Desert and the seasonally dry tropical forests for both species. W is the static of the test, and large W values indicate greater differences between species distributions. d.f are the degrees of freedom, and the statistically difference for P< 0.05.

Species	w	d.f	Р
Pampas Cat	2.8953	2	0.2351
Sechuran Fox	4.1528	2	0.1254

ZOORENCH

Acknowledgements: Funding was provided by the Mohamed bin Zayed Species Conservation Fund, Small Wild Cat Conservation Foundation, and San Diego Zoo Global. We thank Servicio Nacional de Áreas Naturales Protegidas (023-2015-SERNANP-DGANP) and Servicio Nacional Forestal y de Fauna Silvestre (0299-2015-SERFOR-SDTFFS) for research authorizations. We are grateful for the support of Jim Sanderson and field volunteers Jorge Novoa, Diego García, Elio Nuñez, Luiggi Quevedo, Ivan Wong, Pablo Martínez, Carlos Pingo, Jean Pierre Castro, Yufani Olaya, Darwin Martínez, and Felipe Sánchez. We also thank Alexander Sliwa and Aisha Uduman for reviewing the final version of the manuscript, as well as anonymous reviewers for their valuable comments.

Author details: ALVARO GARCÍA-OLAECHEA has a master degree in ecology and conservation. He is interested in the effect of anthropogenic activities on the medium to large-sized mammals, mainly in northwestern Peru and in the Atlantic Forest of Brazil. He has experience in camera trapping, radio-telemetry, and environmental education. CINDY M. HURTADO is a PhD candidate, working on carnivore connectivity in the dry forest of Peru and Ecuador. She is interested in the ecology and conservation of medium to large-sized mammals, and has experience in remote sensing, camera trapping, and radio-telemetry.

Author contribution: AGO and CMH designed the study, and collected and analyzed the data. AGO wrote the article and CMH provided relevant comments and revisions.
 Journal of Threatened Taxa | www.threatenedtaxa.org | 17 February 2020 | 12(2): 15251–15255

 ISSN 0974-7907 (Online) | ISSN 0974-7893 (Print)
 PLATINUM

 DOI: https://doi.org/10.11609/jott.5386.12.2.15251-15255
 OPEN ACCESS



First photographic record of Jungle Cat *Felis chaus* Schreber, 1777 (Mammalia: Carnivora: Felidae) in Haripur District, Pakistan

Afzal Anjum 10, Angie Appel 20 & Muhammad Kabir 30

^{1,3} Department of Forestry & Wildlife Management, University of Haripur, Haripur, Pakistan.
 ² Wild Cat Network, Auf dem Dörnchen 14, 56470 Bad Marienberg, Germany.
 ¹ afzaalanjum@yahoo.com, ² angie@wild-katze.org, ³ kabir_ajk@hotmail.com (corresponding author)

Abstract: The Jungle Cat *Felis chaus* was recorded in Pakistan's Haripur District during a camera trapping survey in March to April 2019. This is the first photographic evidence of its presence outside a protected area in northern Pakistan.

Keywords: camera trapping, Khyber Pakhtunkhwa Province, small wild cat.

Little is known about the status and conservation needs of the Jungle Cat Felis chaus in Pakistan (Sheikh & Molur 2004). Roberts (1977) considered it "the most widely distributed and adaptable smaller cat" in the country that is "well able to hold its own in areas of human settlement". It is thought to favour riverine thickets and irrigated plantations (Roberts 1977). In 1979 and 1980, about 169,000 Jungle Cat skins were imported to the United States, most of which originated in Pakistan and India (McMahan 1986). In the Indian subcontinent, it is threatened by habitat loss due to industrialisation and urbanisation of scrubland and low intensity agricultural areas (Gray et al. 2016). In Pakistan, its natural habitat was assessed in 2004 to be declining by <10% within 10 years due to changes in land use (Sheikh & Molur 2004). Since this assessment, a few

authors announced its presence in several protected areas in the country (Ali et al. 2003; Nawaz 2008; Khan & Siddiqui 2009; Laghari 2011a, Rais et al. 2011; Khan et al. 2012, 2015; Begum et al. 2013). They only referred to sightings and indirect observations without providing photographic evidence. To date, a comprehensive view of the cat's contemporary distribution in Pakistan is lacking.

Here we report the first photographic record of the Jungle Cat in northern Pakistan, obtained during a brief camera trapping survey in a human-dominated area.

STUDY AREA

This survey was conducted in the frame of a program to document the wildlife in a rural landscape in Haripur District. This district is located in Pakistan's Khyber Pakhtunkhwa Province north of Islamabad and known in particular for production of *Citrus* and other fruits (Shah et al. 2010; Ali et al. 2013). Legumes and cereals such as Maize *Zea mays*, Wheat *Triticum aestivum* and Barley *Hordeum vulgare* are also cultivated (Fazal et al. 2010). Native wild flora includes *Dalbergia*, *Morus* and *Acacia* (Fazal et al. 2010).

Editor: Shomita Mukherjee, SACON, Coimbatore, India.

Date of publication: 17 February 2020 (online & print)

Citation: Anjum, A., A. Appel & M. Kabir (2020). First photographic record of Jungle Cat *Felis chaus* Schreber, 1777 (Mammalia: Carnivora: Felidae) in Haripur District, Pakistan. *Journal of Threatened Taxa* 12(2): 15251–15255. https://doi.org/10.11609/jott.5386.12.2.15251-15255

Copyright: © Anjum et al. 2020. Creative Commons Attribution 4.0 International License. JoTT allows unrestricted use, reproduction, and distribution of this article in any medium by providing adequate credit to the author(s) and the source of publication.

Funding: No funds were disbursed by any agency for this project, but only equipment provided through University of Haripur.

Competing interests: The authors declare no competing interests.

Author contribution: A. Anjum conducted fieldwork; A. Appel & M. Kabir wrote the article.

Acknowledgements: We thank University of Haripur for providing equipment, and Pheasantry guards Muhammad Ramzan and Waseem Ahmad for their help in camera trapping. We are grateful to Pak-China and Hazara Phosphate Fertilizers Limited for cooperation and logistic support during the survey. Shahbaz Alam and Tahir Abbas Awan kindly provided photographs taken in Langh Lake Wildlife Sanctuary and Sialkot District. We greatly appreciate constructive comments by three anonymous reviewers.



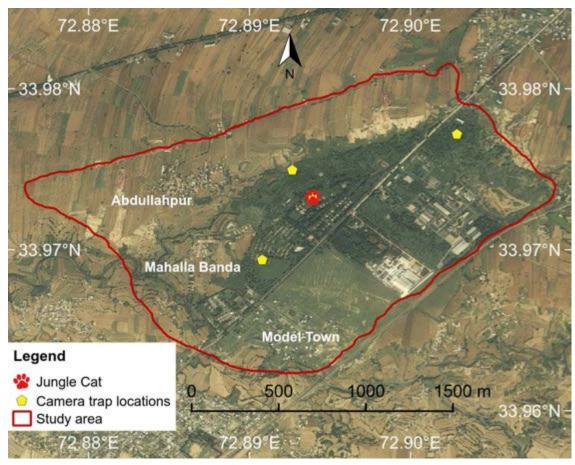


Figure 1. A satellite view of the study area in Haripur District, Pakistan.

The 3.5km² large study area encompasses three villages and an industrial estate (Figure 1). The agricultural fields surrounding residential areas are interspersed with grazing ground for small livestock, patches of natural bushland and small orchards (Image 1). Elevation ranges from 493m to 513m.

December and January are the coldest months in the area (Fazal et al. 2010), with temperatures dropping to 3°C and 4°C and a precipitation of 48mm and 74mm per month, respectively (Weather Atlas 2019). June and July are the hottest months (Fazal et al. 2010), with temperatures of 39°C and 37°C, respectively, and a maximum rainfall of 246mm (Weather Atlas 2019).

MATERIAL AND METHODS

Two Bushnell Trophy HD camera traps (model Essential 119736 with infrared flash) were deployed with a distance of 500–900 m between locations. They were mounted at four locations at a height of 40–50 cm above ground. They were set to be active for 24hr and to take three consecutive photographs at an interval of one second. A scent lure for attracting furbearers (Kaatz



Image 1. Orchard around a camera trap location within the study area. This location is surrounded by residential buildings.

Bros. Beaver Lure) was spread on stones and on wood in front of the camera traps.

Sunset and sunrise times were obtained using the database of the Astronomical Applications Department of the United States Naval Observatory (2019).

First photo record of Jungle Cat in Haripur District, Pakistan

.

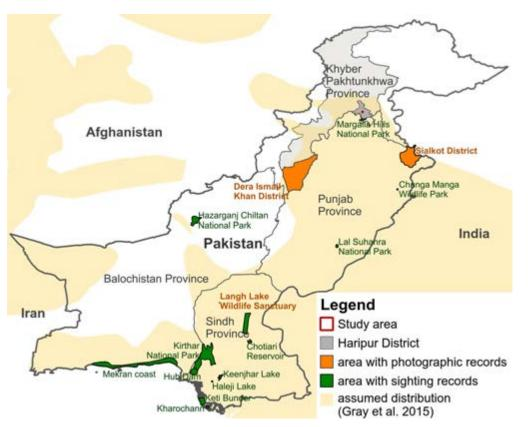


Figure 2. The Jungle Cat in Pakistan: areas with records and assumed distribution in the 21st century.

RESULTS

Camera trapping was carried out from 2 March to 28 April 2019, with a total survey effort of 56 camera trap days. A Jungle Cat was recorded at an elevation of 510m; it repeatedly entered a residential area in the night of 14 to 15 March between 23.11h and 01.18h (Image 2).

Other wildlife species recorded by the camera traps comprise Golden Jackal *Canis aureus* and Wild Boar *Sus scrofa*. Red Fox *Vulpes vulpes*, Indian Grey Mongoose *Herpestes edwardsi*, Cape Hare *Lepus capensis*, Indian Crested Porcupine *Hystrix indica*, and Indian Flying Fox *Pteropus giganteus* were sighted.

DISCUSSION

Our record appears to be among the northernmost records of the Jungle Cat in Pakistan (Figure 2). Roberts (1977) considered it to be less common in this part of the country than farther south, based on hunting records available at the time. It is thought to be present in Margalla Hills National Park in Islamabad Capital Territory, and in Punjab Province in Changa Manga Wildlife Park and Lal Suhanra National Park (Sheikh & Molur 2004). In Balochistan Province, it was sighted in Hazarganj Chiltan National Park (Khan & Siddiqui 2009) and Mekran coastal wetlands (Ali et al. 2003). In Sindh Province, it was sighted in wetlands surrounding the Nara canal (Laghari 2011a), and by local people in the Chotiari Reservoir area, a wetland located in eastern Sindh Province (Rais et al. 2011). Farther south, it was sighted around Keenjar and Haleji Lakes (Khan et al. 2012), in Kirthar National Park (Khan et al. 2013), Hub Dam area (Begum et al. 2013) and in coastal wetlands (Nawaz 2008; Laghari 2011b). Its alleged presence in the Thar Desert based on tracks found in sand (Khan et al. 2015) needs to be authenticated. To date, photographic evidence does not exist from any of the above-mentioned areas.

Our record corroborates the often expressed notion that the Jungle Cat inhabits agricultural lands and frequents human settlements in their vicinities (Roberts 1977; Nowell & Jackson 1996; Sunquist & Sunquist 2002; Baker et al. 2003; Ogurlu et al. 2010). Also in neighbouring Iran, it was frequently sighted outside protected areas close to agricultural lands, poultry farms and fish ponds (Sanei et al. 2016).

Jungle Cats were photographed by day in Dera Ismail Khan District in southern Khyber Pakhtunkhwa Province (Muhammad Ali, pers. comm. December 2018), in Sialkot



Image 2. Jungle Cat recorded in a residential area in the night of 14 to 15 March 2019.



Image 3. Jungle Cat photographed in Sialkot District.

District in Punjab Province (Image 3), and in Langh Lake Wildlife Sanctuary in Sindh Province (Image 4). Records in India and Iran indicate that it is active both by day and after dark (Mukherjee 1989; Majumder et al. 2011; Kalle et al. 2013; Kumara et al. 2014; Sanei et al. 2016).

The detection of only two other wildlife species may be due to the limitations of this survey, both in time and available equipment. The scent lure used in front of



Image 4. Jungle Cat photographed in Langh Lake Wildlife Sanctuary.

camera traps might have scared off smaller mammals.

Further effort is needed to obtain a comprehensive view of the Jungle Cat's current distribution and ecology in Pakistan. To widen the knowledge on the species, we suggest to create an online database and encourage wildlife photographers and citizen scientists to share their records. This would facilitate to model its distribution and habitat use.

In Pakistan, camera traps were first used in wildlife research targeting Snow Leopard *Panthera uncia* in May 2006 (McCarthy et al. 2007). Wildlife scientists targeting smaller carnivores mostly relied on sign surveys and binoculars, e.g., Rais et al. (2009), Khan & Siddiqui (2009), Khan et al. (2013, 2015), Begum et

First photo record of Jungle Cat in Haripur District, Pakistan

al. (2013), and Zehra et al. (2014). Only in 2011 were camera traps used for documenting the presence of a small wild cat in Pakistan, i.e., Eurasian Lynx Lynx lynx in the Hindu Kush mountains (Din et al. 2013). To date, only scanty information is available about other small wild cats in the country (Sheikh & Molur 2004). With this article, we hope to inspire fellow Pakistani wildlife scientists to initiate camera trap surveys as well. Surveys targeting Jungle Cat, Caracal Caracal caracal, Fishing Cat Prionailurus viverrinus, Leopard Cat P. bengalensis, Pallas's Cat Otocolobus manul, and Asian Wildcat Felis lybica ornata are urgently needed to acquire baseline data on their status and conservation needs in Pakistan.

REFERENCES

- Ali, S., A. Shehzad, M.A. Rafi & A. Zia (2013). Insect pollinators of Litchi from District Haripur, Pakistan. *Pakistan Journal of Agricultural Research* 26(3): 220–229.
- Ali, Z., M. Arshad & M. Akhtar (2003). Biological analysis of Mekran coastal wetlands complex, Pakistan. Pp. 99–140 in: Ahmad, M. & A.R. Shakoori (eds.). Proceedings of 23rd Pakistan Congress of Zoology. University of Arid Agriculture, Rawalpindi, 324pp.
- Baker, M.A., K. Nassar, L. Rifai, M. Qarqaz, W. Al-Melhim & Z. Amr (2003). On the current status and distribution of the Jungle Cat, *Felis chaus*, in Jordan (Mammalia: Carnivora). *Zoology in the Middle East* 30(1): 5–10. https://doi.org/10.1080/09397140.2003.10637982
- Begum, A., M.Z. Khan, S.A. Ghalib, A.R. Khan, A. Zehra, B. Hussain, S. Siddiqui & F. Tabbassum (2013). Current status of mammals and reptiles at Hub Dam area, Sindh/Balochistan, Pakistan. *Current World Environment* 8(3): 407–414.
- Din, J.U., F. Zimmermann, M. Ali, K. Ali Shah, M. Ayub & S. Khan (2013). Population assessment of Himalayan Lynx (*Lynx lynx isabellinus*) and conflict with humans in the Hindu Kush mountain range of District Chitral, Pakistan. *Journal of Biodiversity and Environmental Sciences* 6(2): 31–39.
- Fazal, H., N. Ahmad, A. Rashid & S. Farooq (2010). A checklist of phanerogamic flora of Haripur Hazara, Khyber Pakhtunkhwa, Pakistan. Pakistan Journal of Botany 42(3): 1511–1522.
- Gray, T.N.E., R.J. Timmins, D. Jathana, J.W. Duckworth, H. Baral & S. Mukherjee (2016). *Felis chaus*. The IUCN Red List of Threatened Species 2016: e.T8540A50651463. Downloaded on 29 July 2019. https://doi.org/10.2305/IUCN.UK.2016-2.RLTS.T8540A50651463. en
- Kalle, R., T. Ramesh, Q. Qureshi & K. Sankar (2013). The occurrence of small felids in Mudumalai Tiger Reserve, Tamil Nadu, India. Cat News 58: 32–35.
- Khan, A.A., W.A. Khan & A.A. Chaudhry (2015). Mammalian diversity in Thar Desert habitat of Tharparkar District, Sindh, Pakistan. *Pakistan Journal of Zoology* 47(5): 1205–1211.
- Khan, M.Z. & S. Siddiqui (2009). Studies on bioecology and fauna of Hazarganji Chiltan National Park and development of ecotourism in protected areas. *Canadian Journal of Pure and Applied Sciences* 5(1): 1371–1384.
- Khan, M.Z., D. Abbas, S.A. Ghalib, R. Yasmeen, S. Siddiqui, N. Mehmood, A. Zehra, A. Begum, T. Jabeen, G. Yasmeen & T.A. Latif (2012). Effects of environmental pollution on aquatic vertebrates and inventories of Haleji and Keenjhar Lakes: Ramsar Sites. *Canadian Journal of Pure and Applied Sciences* 6(1): 1759–1783.
- Khan, M.Z., S.A. Ghalib, A.R. Khan, A. Zehra, R. Yasmeen, B. Hussain, S. Siddiqui, D. Abbas, F. Fatima, A. Begum & T. Jabeen (2013). Current habitat, distribution and status of the mammals of Khirthar Protected Area Complex, Sindh. *Canadian Journal of Pure and Applied Sciences* 7(2): 2347–2356.

- Kumara, H.N., O. Thorat, K. Santhosh, R. Sasi & H.P. Ashwin (2014). Small carnivores of Biligiri Rangaswamy Temple Tiger Reserve, Karnataka, India. *Journal of Threatened Taxa* 6(12): 6534–6543. https://doi.org/10.11609/JoTT.o3766.6534-43
- Laghari, F.A. (2011a). Ecological assessment of fauna at Nara Wetland Complex, District Khairpur, Sindh. Baseline Survey 2010–2011. WWF Pakistan – Indus for All Programme, Karachi, 101pp.
- Laghari, F.A. (2011b). Ecological assessment of fauna at Kharochann, District Thatta, Sindh. Baseline Survey 2010–2011. WWF Pakistan – Indus for All Programme, Karachi, 102pp.
- Majumder, A., K. Sankar, Q. Qureshi & S. Basu (2011). Food habits and temporal activity patterns of the Golden Jackal *Canis aureus* and the Jungle Cat *Felis chaus* in Pench Tiger Reserve, Madhya Pradesh, India. *Journal of Threatened Taxa* 3(11): 2221–2225. https://doi.org/10.11609/JoTT.02713.2221-5
- McCarthy, T., J. Khan, J. Ud-Din & K. McCarthy (2007). First study of Snow Leopards using GPS-satellite collars underway in Pakistan. *Cat News* 46: 22–23.
- McMahan, L.R. (1986). The international cat trade, pp. 461–488. In: Miller, S.D. & D.D. Everett (eds). *Cats of the World: Biology, Conservation, and Management*. National Wildlife Federation, Washington, DC, 501pp.
- Mukherjee, S. (1989). Ecological separation of four sympatric carnivores in Keoladeo Ghana National Park, Bharatpur, Rajasthan, India. Saurashtra University, Rajkot, 88pp.
- Nawaz, R. (2008). Detailed ecological assessment of fauna, including limnology studies at Keti Bunder 2007–2008. WWF Pakistan Indus for All Programme, Karachi, 210pp.
- Nowell, K. & P. Jackson (1996). Jungle Cat, *Felis chaus* Schreber, 1777. Pp. 83–85 in: *Wild Cats. Status Survey and Conservation Action Plan.* IUCN/SSC Cat Specialist Group, Gland, Switzerland, 421pp.
- **Ogurlu, I., E. Gundogdu & I.C. Yildirim (2010).** Population status of Jungle Cat (*Felis chaus*) in Egirdir Lake, Turkey. *Journal of Environmental Biology* 31(1): 179–183.
- Rais, M., M.Z. Khan, D. Abbass, G. Akber & R. Nawaz (2011). A qualitative study on wildlife of Chotiari Reservoir, Sanghar, Sindh, Pakistan. *Pakistan Journal of Zoology* 43(2): 237–247.
- Rais, M., M.Z. Khan, S.A. Ghalib, D. Abbass, W.A. Khan, S. Islam & A. Husnain (2009). Recent records of Smooth-coated Otter (*Lutrogale perspicillata*) from Sindh, Pakistan. *Pakistan Journal of Zoology* 41: 413–414.
- Roberts, T.J. (1977). Felis chaus. Pp. 140–142 in: The Mammals of Pakistan. Ernest Benn Limited, London and Tonbridge, 361pp.
- Sanei, A., M. Mussavi, K. Rabie, M.S. Khosravi, L. Julaee, F. Gudarzi, B. Jaafari & M. Chalani (2016). Distribution, characteristics and conservaiton of the Jungle Cat in Iran. *Cat News* Special Issue 8: 51–55.
- Shah, N., M. Khan, N. Khan, M. Idrees & I. Haq (2010). Profit margins in Citrus fruit business in Haripur district of NWFP, Pakistan. *Sarhad Journal of Agriculture* 26(1): 135–140.
- Sheikh, K.M. & S. Molur (2004). Status and Red List of Pakistan's Mammals. Based on the Conservation Assessment and Management Plan. IUCN Pakistan, Islamabad, 312pp.
- Sunquist, M. & F. Sunquist (2002). Jungle Cat *Felis chaus* Schreber, 1777. Pp. 60–66 in: *Wild Cats of the World*. University of Chicago Press, Chicago, Illinois, 462pp.
- United States Naval Observatory (2019). The Astronomical Almanac Online! Astronomical Applications Department, https://www. aa.usno.navy.mil/data/ Accessed on 29 October 2019
- Weather Atlas (2019). Climate in Haripur, Pakistan. Electronic version at https://www.weather-pk.com/en/pakistan/haripur-climate accessed on 31 August 2019.
- Zehra, A., S.A. Ghalib, M.Z. Khan, B. Hussain, A. Begum, A.R. Khan, F. Tabbassum & T.A. Lateef (2014). Current Distribution and Status of the Wildlife of Deh Akro-2 Wildlife Sanctuary, District Shaheed Benazirabad, Sindh, Pakistan. *International Journal of Biology and Biotechnology* 11(2–3): 351–356.



 Journal of Threatened Taxa | www.threatenedtaxa.org | 17 February 2020 | 12(2): 15256–15261

 ISSN 0974-7907 (Online) | ISSN 0974-7893 (Print)
 PLATINUM

 DOI: https://doi.org/10.11609/jott.5227.12.2.15256-15261
 OPEN ACCESS





()

New record on Asiatic Golden Cat *Catopuma temminckii* Vigors & Horsfield, 1827 (Mammalia: Carnivora: Felidae): photographic evidence of its westernmost distribution in Gaurishankar Conservation Area, Nepal

Narayan Prasad Koju¹⁽¹⁾, Bijay Bashyal²⁽¹⁾, Bishnu Prasad Pandey³⁽¹⁾, Shankar Thami⁴⁽¹⁾, Man Kumar Dhamala⁵⁽¹⁾ & Satya Narayan Shah⁶⁽²⁾

¹ Center for Post Graduate Studies, Nepal Engineering College, Pokhara University, Nepal.

¹Department of Psychology, University of Washington, Seattle, Washington, USA.

^{1,2,5} Central Department of Environmental Science, Tribhuvan University, Kathmandu, Nepal.

¹ Naaya Aayam Multi-disciplinary Institute (NAMI College), Jorpati, Kathmandu, Nepal.

^{3,4,6} Gaurishankar Conservation Area Project, National Trust for Nature Conservation (GCAP/NTNC), Nepal.

¹ npkoju.2003@gmail.com (corresponding author), ² bijay.bashyal049@gmail.com, ³ pandeyb@gmail.com, ⁴ thamishankar@gmail.com,

⁵ mkdhamala@cdes.edu.np, ⁶ satyashah6@gmail.com (corresponding author)

Abstract: The Asiatic Golden Cat *Catopuma temminckii* is poorly known in Nepal and was previously recorded only twice in the eastern part of the country. We conducted a camera trap survey in the Lapchi Valley (32km²) of Gaurishankar Conservation Area (GCA), a protected area in north-central Nepal, from October 2018 to April 2019. Eleven cameras were deployed to record mammalian diversity in a 2×2 km² grid across Lapchi block of GCA. During the study period, four photos and three videos (each of 10 seconds length) of Asiatic Golden Cats were recorded at an elevation of 2,540m at a single camera trap station. This is the first photographic record of Asiatic Golden Cat in this region of Nepal extending the distribution of the species further west in the Himalaya. A more detailed study on its distribution, population size and behaviour is warranted in the near future to implement appropriate conservation measures.

Keywords: Camera trap survey, capture rate, Himalaya, Lapchi Valley, small wild cats, threatened species.

The Asiatic Golden Cat *Catopuma temminckii* is one of the 12 wild felid species recorded in Nepal (Lamichhane et al. 2016), where it is the least studied species and listed as Data Deficient in the National Red List (Jnawali et al. 2011). It is a shy and elusive mammal with characteristic markings such as two distinctive mustache-like white facial stripes, longitudinal markings on the forehead, two white stripes lining the inner rims of the eyes and a white underside on the tail (Jnawali et al. 2011). Its global population has been assessed as Near Threatened and it is thought to be decreasing due to extensive habitat loss and poaching across its range (McCarthy et al. 2015). It is listed on Appendix I

Editor: Angie Appel, Wild Cat Network, Bad Marienberg, Germany.

Date of publication: 17 February 2020 (online & print)

Citation: Koju, N.P., B. Bashyal, B.P. Pandey, S. Thami, M.K. Dhamala & S.N. Shah (2020). New record on Asiatic Golden Cat *Catopuma temminckii* Vigors & Horsfield, 1827 (Mammalia: Carnivora: Felidae): photographic evidence of its westernmost distribution in Gaurishankar Conservation Area, Nepal. *Journal of Threatened Taxa* 12(2): 15256–15261. https://doi.org/10.11609/jott.5227.12.2.15256-15261

Copyright: © Koju et al. 2020. Creative Commons Attribution 4.0 International License. JoTT allows unrestricted use, reproduction, and distribution of this article in any medium by providing adequate credit to the author(s) and the source of publication.

Funding: Gaurishankar Conservation Area Project/National Trust for Nature Conservation (GCAP/NTNC) and University Grant Commission Nepal.

Competing interests: The authors declare no competing interests.

Acknowledgements: We would like to thank Gaurishankar Conservation Area Project/National Trust for Nature Conservation (GCAP/NTNC) and University Grant Commission Nepal for permission and fund to conduct research. We acknowledge technical support and suggestions from William V. Bleisch (China Explore and Research Society), Randall Kyes (University of Washington), Naresh Kusi (Resources Himalaya), and the reviewers. We are thankful to the porters (local guide), people of Lapchi Village and Lamas of 'Chora Gephel Ling' monastery for the cooperation.



Asiatic Golden Cat in Gaurishankar Conservation Area

of the Convention on International Trade in Endangered Species of Wild Fauna and Flora (McCarthy et al. 2015). To date, the cat is known to occur in the foothills of the Himalaya (Ghimirey & Pal 2009; Bashir et al. 2011; Rai et al. 2019), China (Jutzeler et al. 2010), and southeastern Asia (Grassman et al. 2005; Johnson et al. 2009; Than Zaw et al. 2014; Pusparini et al. 2014) (Figure 1). According to the IUCN Red List, the distribution of the Asiatic Golden Cat is limited up to Makalu Barun National Park in eastern Nepal (McCarthy et al. 2015).

Recent camera trap studies provided important records of the species' occurrence in eastern Nepal (Rai et al. 2019), in Bhutan (Tempa et al. 2013; Dhendup 2016; Dhendup et al. 2016), and in northeastern India (Choudhury 2007; Lyngdoh et al. 2011; Gouda et al. 2016; Nadig et al. 2016; Chatterjee et al. 2018; Mukherjee et al. 2019; Ghose et al. 2019; Nijhawan et al. 2019). Currently, there is a lack of research and conservation action as a result of which very little is known about the species in Nepal (Jnawali et al. 2011). The results of this study contribute important new information about its occurrence in the Himalaya of central Nepal.

STUDY AREA

The present study was conducted to assess the distribution and activity patterns of wildlife in Lapchi Valley of Gaurishankar Conservation Area (GCA) as part of a biodiversity monitoring program funded by National Trust for Nature Conservation (NTNC) in the frame of GCA project. GCA was declared as conservation area in January 2010. It comprises sub-tropical to nival bio-climatic zones with 16 major vegetation types and a faunal diversity of 235 bird, 34 mammal, 16 fish, 14 snake, 10 amphibian, and eight lizard species (NTNC 2013). Musk Deer Moschus leucogaster, Assam Macaque Macaca assamensis, Snow Leopard Panthera uncia, and Leopard Cat Prionailurus bengalensis are some of the nationally threatened species living in GCA (NTNC 2013). Major precipitation in the area includes rain during the summer monsoon from June to August and snow in winter from January to March (NTNC 2013).

GCA is divided into six blocks, namely Gumba, Lambagar/Lapchi, Rolwaling, Bigu/Kalinchowk, Marbu-Khare, and Gumdel/Marbu (NTNC 2013). The study area in Lambagar/Lapchi Block extends across Bigu Rural Municipality of Dolakha District and is surrounded by China in the west, north, and east (Figure 2). The Lapchi

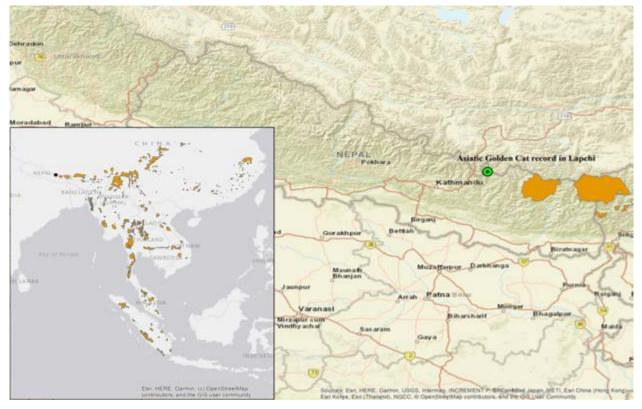


Figure 1. Asiatic Golden Cat recorded in Lapchi Valley of Gaurishankar Conservation Area (green circle with black dot) and the current global distribution of Asiatic Golden Cat (in orange, map modified from McCarthy et al. 2015).

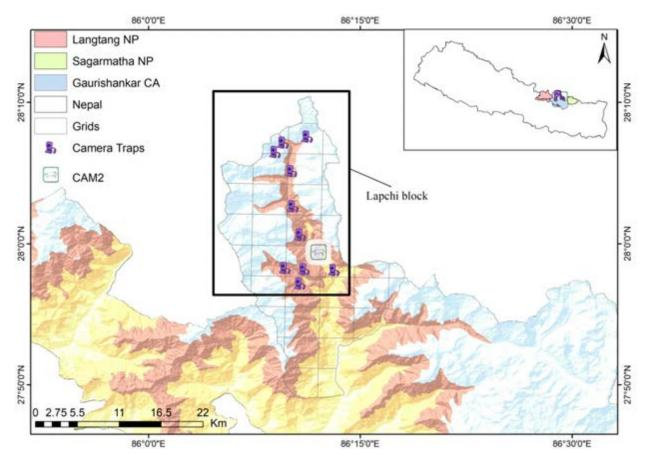


Figure 2. Study area in Lapchi block of GCA with camera trap locations, geo-processed between 2,100m and 4,100m elevation (in pink). The location where the Asiatic Golden Cat was recorded is indicated by the CAM2 icon.

Block consists of four vegetation types, namely, *Betula utilis* forest, mixed forest of *Abies spectabilis*, *Betula utilis*, *Rhododendron campanulatum*, and *Juniperus indica*, Rhododendron forest dominated by *R. campanulatum*, and alpine scrub dominated by Rhododendron shrubs (NTNC 2013). Sherpa people are the main residents of this area. They rear domestic Yak *Bos grunniens* as their livelihood and implement a shifting grazing system (NTNC 2013).

MATERIALS AND METHODS

During October 2018, a total of 11 camera traps (Bushnell Trophy Model #119537C and Model #119405C) were deployed at elevations of 2,200–4,200 m across the Lapchi Block. The block was divided into a grid of 2×2km² cells, and camera traps were deployed on the basis of accessibility and resource availability with a distance of at least 2km from each other. The infrared cameras are motion and heat sensitive at a range up to 15m. During the study period, two cameras were lost and one malfunctioned, leaving a total of eight cameras functioning for the duration of the study. Indirect signs such as faecal droppings, fur remains, latrine, and tracks of mammals were considered for selecting suitable sites for camera trap placement.

Camera model #119537C was set to take photographs, and model #119405C was set to hybrid mode for taking both photographs and videos simultaneously. All camera traps were active for 24 hours and set to take three images at an interval of one second between consecutive images and one minute between triggers. The camera traps were placed at a height of 30-40 cm above ground. Consecutive images of individuals of the same species at an interval of 30 minutes between triggering events, different individuals of same or different species in successive photographs, and nonconsecutive photos of individuals of the same species at the same site were considered independent events. Blank images and images from which species could not be identified were not included in the analysis. Photo capture rate index (PCRI) is defined as independent events per camera trap days ×100 (Carbone et al. 2001).

Asiatic Golden Cat in Gaurishankar Conservation Area

RESULTS

Our study in Lapchi Valley lasted from 22 October 2018 to 6 April 2019 with a total survey effort of 1,476 camera trap days. The Asiatic Golden Cat was photographed (Image 1) at a single camera trap station in altogether three independent events (PCRI 0.20), consisting of four photographs and three videos of 10 seconds each (Video 1). This station was deployed in a mixed hardwood forest comprising *Acer*, *Betula alnoides*, *Abies spectabilis*, *Tsuga dumosa*, *Rhodendron campanulatum*, *Litsea oblonga* and other associated plants. This camera trap was active for a total of 188 camera trap days and recorded altogether 239 independent events (Table 1). These events show the cat coming from uphill on a wildlife trail that was also frequented by Assam Macaque, rodents, birds, and ungulates.

DISCUSSION

We report the first photographic record of an Asiatic Golden Cat in GCA, Nepal. This record indicates that the species occurs farther west than previously recorded (McCarthy et al. 2015), extending its distribution by about 130km farther west in the Himalaya. Interestingly, Schaller (1980) reported a direct observation of the cat in Lapchi Valley. The results of our survey corroborates this sighting after nearly 40 years, and provide important information on the overall distribution and occurrence of the Asiatic Golden Cat.

In Nepal, it is thought to also occur along mid-hills and within Annapurna Conservation Area as far west as Rara National Park (Jnawali et al. 2011). To date, it has, however, not been documented in the western Nepal Himalayas. A study conducted in the eastern mid-hills of Annapurna Conservation Area using camera trap and indirect sign surveys did not yield any evidence for the

Asiatic Golden Cat in that area (Appel et al. 2012). Its occurrence in Nepal was previously authenticated only in eastern Himalaya, namely, in Makalu Barun National Park (Ghimirey & Pal 2009), Tinjure-Milke-Jaljale area in the Himalayan foothills (Rai et al. 2019), and in the Kangchenjunga Landscape (Lama et al. 2019).

In Lapchi Valley, the Asiatic Golden Cat moved along a wildlife trail in a hardwood forest that was also repeatedly used by Long-tailed Mountain Shrew, Assam Macaque, Kalij Pheasant and other birds. We therefore assume, that these species are potential prey of the Asiatic Golden Cat. Its prey spectrum is thought to consist of rodents, primates, snakes, lizards, and birds (Nowell & Jackson 1996). Scat samples of Asiatic Golden Cat collected by Kawanishi & Sunquist (2008) in a protected area in peninsular Malaysia contained remains of murids, small reptiles, *Tragulus*, and Dusky Leaf Monkey *Trachypithecus obscurus*.

As shown in Table 2, the PCRI of the Asiatic Golden Cat in our study area was similar to PCRI values obtained in Bhutan's Royal Manas National Park (Tempa et al. 2013), Nepal's Tinjure-Milke-Jaljale area (Rai et al. 2019), and India's Buxa Tiger Reserve (Ghose et al. 2019), but higher than in Makalu Barun National Park (Ghimirey et al. 2012). In contrary, in areas where survey effort exceeded 3,400 camera trap days, the Asiatic Golden Cat was recorded at PCRI values of 0.48 and higher (Johnson et al. 2009; Haidir et al. 2013; Pusparini et al. 2014; Mukherjee et al. 2016). This highlights the importance of increasing survey effort in GCA, both spatially and temporally, for obtaining meaningful data on the Asiatic Golden Cat in this area.

Gaurishankar Conservation Area is an area of high biodiversity, however, there are several threats to its ecological sustainability. The Lapchi Valley is part of an ancient trade route to Tibet. Two hydropower projects have been proposed to be constructed, and



Image 1. Asiatic Golden Cat recorded in Gaurishankar Conservation Area on 21 February 2019. © Gaurishankar Conservation Area Project, NTNC.

Table 1. Details of Asiatic Golden Cat recorded in Lapchi Valley of Gaurishankar Conservation Area, with independent images of other species recorded at this location (27.990°N, 86.200°E; 2,540m).

Date and time	Other species recorded at this location
15.ii.2019, 02.02h	Assam Macaque (n=36), Long-tailed Mountain Shrew Soriculus macrurus (n=18), Masked Palm Civet Paguma larvata (n=1) Birds: Blue Whistling Thrush Myophonus caeruleus
21.ii.2019, 18.21h	(n=35), Kalij Pheasant Lophura leucomelanos (n=11), Yellow-billed Blue Magpie Urocissa flavirostris (n=1) Ungulates: Himalayan Goral Naemorhedus goral (n=55), Himalayan Serow Capricornis thar (n=30), Himalayan Tahr Hemitragus iemlahicus (n=23),
26.ii.2019, 18.00h	Barking Deer <i>Muntiacus muntjak</i> (n=23), Domestic Yak (n=3)

Study area	Total camera trap days	Independent events	Photo capture rate index (PCRI)	Source
Gaurishankar Conservation Area, Nepal	1,476	3	0.20	This study
Makalu Barun National Park, Nepal	1,184	1	0.08	Ghimirey et al. 2012
Tinjure-Milke-Jaljale area, Nepal	406	1	0.25	Rai et al. 2019
Buxa Tiger Reserve, West Bengal, India	2,366	6	0.25	Ghose et al. 2019
Royal Manas National Park, Bhutan	2,036	3	0.15	Tempa et al. 2013
Khangchendzonga Biosphere Reserve, Sikkim, India	6,278	25	0.5 (0.34–0.66)	Bashir et al. 2011
Eaglenest Wildlife Sanctuary, Arunachal Pradesh, India	8,044	39	0.48	Mukherjee et al. 2016
Nam Et-Phou Louey National Protected Area, Laos	8,499	48	0.56	Johnson et al. 2009
Gunung Leuser National Park, Sumatra, Indonesia	3,452	25	0.72	Pusparini et al. 2014
Kerinci Seblat landscape, Sumatra, Indonesia	9,255	123	1.33	Haidir et al. 2013

the government of Nepal is planning to open a road linking the border of Nepal and China, which would run through this valley. Such infrastructure development activities usually entail an increase in human presence, which in turn might lead to an increase of illegal hunting and poaching in the area. Heinen & Leisure (1993) recorded nine coats made from furs of Asiatic Golden Cat in tourist shops of Kathmandu, which were thought to have originated in India. Hunting and trapping for fur (Heinen & Leisure 1993), habitat loss and degradation, and human-wildlife negative interaction are the major threats to the Asiatic Golden Cat in the country (Jnawali et al. 2011).

In Nepal, no research activities have specifically targeted the Asiatic Golden Cat. To date, the records of the species in Nepal come in the form of anecdotal data from camera trap studies focused on other species. The finding from our study indicates that the Himalaya in Nepal likely serve as an important habitat core at the western extent of the species' range. Owing to the lack of information on the species in Nepal, and the importance of this area in the global distribution of the species, it is imperative that there be targeted studies of the species in the country, with a particular focus on its distribution, population status, habitat requirements and general ecology in Nepal.

REFERENCES

- Appel, A., Y. Ghimirey & R. Acharya (2012). Status assessment of wild felids with a special focus on Clouded Leopard and Asian Golden Cat in the Hugu-Kori forest, Annapurna Conservation Area, Nepal. Report submitted to the Point Defiance Zoo and Aquarium and the Wuppertal Zoo Association, 24pp.
- Bashir, T., T. Bhatacharya, K. Poudyal & S. Sathyakumar (2011). Notable observations on the melanistc Asiatic Golden Cat (*Pardofelis temminckii*) of Sikkim, India. *NeBIO* 2(1): 1–4.

- Carbone, C., S. Christie, K. Conforti, T. Coulson, N. Franklin, J.R. Ginsberg, M. Griffiths, J. Holden, K. Kawanishi, M. Kinnaird, R. Laidlaw, A. Lynam, D.W. Macdonald, D. Martyr, C. McDougal, L. Nath, T. O'Brien, J. Seidensticker, D.J.L. Smith, M. Sunquist, R. Tilson & W.N. Wan Shahruddin (2001). The use of photographic rates to estimate densities of Tigers and other cryptic mammals. *Animal Conservation* 4: 75–79. https://doi.org/10.1017/S1367943001001081
- Chatterjee, P., K. Mondal, K. Chandra & B. Tripathy (2018). First photographic evidence of Asian Golden Cat *Catopuma temminckii* (Vigors and Horsfield, 1827) from Neora valley National Park, Central Himalayas, India. Zoological Survey of India 118(2): 128– 132. https://doi.org/10.26515/rzsi/v118/i2/2018/121437
- Choudhury, A. (2007). Sighting of Asiatic Golden Cat in the grasslands of Assam's Manas National Park. Cat News 47: 29.
- Dhendup, T. (2016). Status of Asiatic Golden Cat Catopuma temminckii Vigors & Horsfield, 1827 (Carnivora: Felidae) in Bhutan. Journal of Threatened Taxa 8(4): 8698–8702. https://doi.org/10.11609/ jott.2560.8.4.8698-8702
- Dhendup, T., T. Tempa & N. Norbu (2016). Camera trap records of Asiatic Golden Cat at high altitudes in Bhutan. Cat News 64: 37–38.
- Ghimirey, Y. & P. Pal (2009). First camera trap image of Asiatic Golden Cat in Nepal. Cat News 51: 19.
- Ghimirey, Y., B. Ghimire, P. Pal, V. Koirala, R. Acharya, B.V. Dahal & A. Appel (2012). Status of felids in Makalu-Barun National Park, Nepal. *Cat News*: 23–27.
- Ghose, M., D. Sharma & N.S. Murali (2019). First photographic evidence of polymorphic Asiatic Golden Cat *Catopuma temminckii* Vigors & Horsfield, 1827 (Mammalia: Carnivora: Felidae) in Buxa Tiger Reserve, West Bengal, India. *Journal of Threatened Taxa* 11(4): 13502–13505. https://doi.org/10.11609/jot.4254.11.4.13502-13505
- Gouda, J., J. Sethy & N.P.S. Chauhan (2016). First photo capture of Asiatic Golden Cat in Dampa Tiger Reserve, Mizoram, India. Cat News 64: 26–27.
- Grassman, L.I. Jr., M.E. Tewes, N.J. Silvy & K. Kreetiyutanont (2005). Ecology of three sympatric felids in a mixed evergreen forest in North-Central Thailand. *Journal of Mammalogy* 86(1): 29–38. https://doi.org/10.1644/1545-1542(2005)086<0029:EOTSFI>2.0. CO;2
- Haidir, I.A., Y. Dinata, M. Linkie & D.W. Macdonald (2013). Asiatic Golden Cat and Sunda Clouded Leopard occupancy in the Kerinci Seblat landscape, west-central Sumatra. *Cat News* 59: 7–10.
- Heinen, J.T. & B. Leisure (1993). A new look at the Himalayan fur trade. Oryx 27(4): 231–238. https://doi.org/10.1017/S0030605300028143
- Jnawali, S.R., H.S. Baral, S. Lee, K.P. Acharya, G.P. Upadhyay, M. Pandey, R. Shrestha, D. Joshi, B.R. Lamichhane, J. Griffiths, A.P.

Asiatic Golden Cat in Gaurishankar Conservation Area

Khatiwada, N. Subedi & R. Amin (2011). The Status of Nepal's Mammals: The National Red List Series, Department of National Parks and Wildlife Conservation, Kathmandu, Nepal, 276pp.

- Johnson, A., C. Vongkhamheng & T. Saithongdam (2009). The diversity, status and conservation of small carnivores in a montane tropical forest in northern Laos. *Oryx* 43(4): 626–633. https://doi.org/10.1017/S0030605309990238
- Jutzeler, E., Y. Xie & K. Vogt (2010). Cats in China: Asiatic Golden Cat. Cat News Special Issue 5: 40–41.
- Kawanishi, K. & M.E. Sunquist (2008). Food habits and activity patterns of the Asiatic Golden Cat (*Catopuma temminckii*) and Dhole (*Cuon alpinus*) in a primary rainforest of Peninsular Malaysia. Mammal Study 33(4): 173–177. https://doi.org/10.3106/1348-6160-33.4.173
- Lama, S.T., J.G. Ross, D. Bista, A.P. Sherpa, G.R. Regmi, M.K. Suwal, P. Sherpa, J. Weerman, S.S. Lama, M. Thapa, L.P. Poudyal & A.M. Paterson (2019). First photographic record of Marbled Cat Pardofelis marmorata Martin, 1837 (Mammalia, Carnivora, Felidae) in Nepal. Nature Conservation 32: 19–34. https://doi.org/10.3897/ natureconservation.32.29740
- Lamichhane, B.R., R. Kadariya, N. Subedi, B.K. Dhakal, M. Dhakal, K. Thapa & K.P. Acharya (2016). Rusty-spotted Cat: 12th cat species discovered in Western Terai of Nepal. *Cat News* 64: 30–33.
- Lyngdoh S., K.M. Selvan, G.V. Gopi & B. Habib (2011). First photographic evidences of two rare cats from Pakke Tiger Reserve, western Arunachal Pradesh. *Current Science* 101: 1284–1286.
- McCarthy, J., S. Dahal, T. Dhendup, T.N.E. Gray, S. Mukherjee, H. Rahman, P. Riordan, N. Boontua & D. Willcox (2015). Catopuma temminckii (errata version published in 2016). The IUCN Red List of Threatened Species 2015: e.T4038A97165437. Retrieved on 02 June 2019. https://doi.org/10.2305/IUCN.UK.2015-4.RLTS. T4038A50651004.en
- Mukherjee, S., P. Singh, A.P. Silva, C. Ri, K. Kakat, B. Borah, T. Tapi, S. Kadur, P. Choudhary, S. Srikant, S. Nadig, R. Navya, M. Björklund & U. Ramakrishnan (2019). Activity patterns of the small and medium felid (Mammalia: Carnivora: Felidae) guild in northeastern India. *Journal of Threatened Taxa* 11(4): 13432–13447. https://doi.org/10.11609/jott.4662.11.4.13432-13447

- Mukherjee, S., R. Athreya, P.V. Karunakaran & P. Choudhary (2016). Ecological species sorting in relation to habitat structure in the small cat guild of Eaglenest Wildlife Sanctuary, Arunachal Pradesh. Technical Report PR-182, Sálim Ali Centre for Ornithology and Natural History, Coimbatore, India, 52pp.
- Nadig, S., R. Navya & A.P. Silva (2016). Small cats in the Himalayan foothills: the Asian Golden Cat of Nongkhyllem Wildlife Sanctuary, India. *Small Wild Cat Conservation News* 2: 23.
- Nijhawan, S., I. Mitapo, J. Pulu, C. Carbone & J.M. Rowcliffe (2019). Does polymorphism make Asiatic Golden Cat the most adaptable predator in eastern Himalayas? The Scientific Naturalist (Ecology) 100(10): e02768. https://doi.org/10.1002/ecy.2768
- Nowell, K. & P. Jackson (1996). Wild cats: status survey and conservation action plan. IUCN, Gland, Switzerland, 406pp.
- NTNC (2013). Gaurishankar Conservation Area-Management Plan (2013-2017). Gaurishankar Conservation Area Project, Dolakha, 166pp.
- Pusparini, W., H.T. Wibisono, G.V. Reddy, Tarmizi & P. Bharata (2014). Small and medium sized cats in Gunung Leuser National Park, Sumatra, Indonesia. Cat News Special Issue 8: 4–9.
- Rai, J., K. Yadav, S. GC, R. Acharya, K. Thapa & Y. Ghimirey (2019). First record of Asiatic Golden Cat from Tinjure-Milke-Jaljale Area, Nepal. *Cat News* 69: 31.
- Schaller, G.B. (1980). Stones of Silence: Journeys in the Himalaya. The University of Chicago Press, Chicago, Illinois, 292pp.
- Tempa, T., M. Hebblewhite, L.S. Mills, T.R. Wangchuk, N. Norbu, T. Wangchuk, T. Nidup, P. Dhendup, D. Wangchuk, Y. Wangdi & T. Dorji (2013). Royal Manas National Park: A hotspot for wild felids, Bhutan. Oryx 47(2): 207–210. https://doi.org/10.1017/ S0030605312001317
- Than Zaw, Than Myint, Saw Htun, Saw Htoo Tha Po, Kyaw Thinn Latt, Myint Maung & A.J. Lynam (2014). Status and distribution of smaller cats in Myanmar. Cat News Special Issue 8: 24–30.



ISSN 0974-7907 (Online) | ISSN 0974-7893 (Print)

DOI: https://doi.org/10.11609/jott.5089.12.2.15262-15266

#5089 | Received 18 December 2019 | Final received 30 January 2020 | Finally accepted 08 February 2020



First photographic evidence of the Asiatic Golden Cat Catopuma temminckii Vigors & Horsfield, 1827 (Mammalia: Carnivora: Felidae) in Sakteng Wildlife Sanctuary, Bhutan

Sonam Wangyel 100, Kumbu Dorji 200, Sonam Tobgay 300 & Norbu Yangdon 400

^{1,2,3,4} Sakteng Wildlife Sanctuary, Department of Forest and Park Services, Phongmey, Trashigang, Bhutan. ¹ sonamwangyel64@gmail.com (corresponding author), ² kumbu30@gmail.com, ³ tobgay88@gmail.com, ⁴ yangdonnorbu@gmail.com

Abstract: The Asiatic Golden Cat Catopuma temminckii is among Asia's least studied wild felids. We report the first photographic evidence of its presence in Sakteng Wildlife Sanctuary, eastern Bhutan, where it was recorded above 3,000m. The photographs show three distinct colour morphs, viz., golden, buff brown, and melanistic. The main threat to the species in the sanctuary appears to be habitat loss due to increasing developmental activities and land use change. Future studies are needed to determine the conservation status of Asiatic Golden Cats in Sakteng Wildlife Sanctuary.

Keywords: camera trap, distribution, Merak, morphs, small wild cats, threats.

The Asiatic Golden Cat Catopuma temminckii has been recorded in several range countries of the Himalaya including Nepal, Bhutan, northeastern India, and Myanmar (Ghimirey & Pal 2009; Bashir et al. 2011; Dhendup 2016; Chatterjee et al. 2018; Mukherjee et al. 2019; Nijhawan et al. 2019; Than Zaw et al. 2014). Elsewhere in southeastern Asia, it occurs in Thailand, peninsular Malaysia, Sumatra, Vietnam, and Cambodia (McCarthy et al. 2015). It is listed as Near Threatened

on the IUCN Red List, mainly because of habitat loss and poaching across its range (McCarthy et al. 2015). Despite its wide distribution, it is among the least studied felids in Asia (Ghimirey & Pal 2009; Dhendup 2016; Chatterjee et al. 2018). In Bhutan, it has been recorded in seven of the country's 10 protected areas (Dhendup et al. 2016).

PLATINUM

()

It inhabits broadleaved forests from an elevation of 150m in the southwest (Dhendup & Dorji 2018) to montane forests at 4,282m in the north (Dhendup et al. 2016). Most of this information was obtained during camera trapping surveys targeting Tiger Panthera tigris and Snow Leopard P. uncia (Dhendup 2016). Records outside the protected area network are limited to the campus of Ugyen Wangchuk Institute for Conservation and Environment in central Bhutan (Vernes et al. 2015) and Gedu Territorial Forest Division in southwestern Bhutan (Dhendup & Dorji 2018). Research on habitat and conservation requirements of the Asiatic Golden Cat has not been carried out in the country (Dhendup 2016).

Sakteng Wildlife Sanctuary in eastern Bhutan

Editor: Angie Appel, Wild Cat Network, Bad Marienberg, Germany.

Date of publication: 17 February 2020 (online & print)

Citation: Wangyel, S., K. Dorji, S. Tobgay & N. Yangdon (2020). First photographic evidence of the Asiatic Golden Cat Catopuma temminckii Vigors & Horsfield, 1827 (Mammalia: Carnivora: Felidae) in Sakteng Wildlife Sanctuary, Bhutan. Journal of Threatened Taxa 12(2): 15262–15266. https://doi.org/10.11609/ iott.5089.12.2.15262-15266

Copyright: © Wangyel et al. 2020. Creative Commons Attribution 4.0 International License. JoTT allows unrestricted use, reproduction, and distribution of this article in any medium by providing adequate credit to the author(s) and the source of publication.

Funding: None.

Competing interests: The authors declare no competing interests.

Acknowledgements: We would like to thank the management of Sakteng Wildlife Sanctuary and the staff of Merak and Sakteng range offices for facilitating this survey within a short period of time



First photographic evidence of Asiatic Golden Cat in Sakteng WS

represents the eastern Himalayan temperate ecosystem and harbours several globally threatened and endangered species—Tiger, Red Panda *Ailurus fulgens*, Himalayan Musk Deer *Moschus chrysogaster*, Arunachal Macaque *Macaca munzala*, Asiatic Black Bear *Ursus thibetanus*, and Himalayan Serow *Capricornis thar*—underlining its importance for wildlife conservation (SWS 2016). Here we report the first records of the Asiatic Golden Cat in Sakteng Wildlife Sanctuary obtained during a camera trapping study to assess its diversity of wildlife.

STUDY AREA

Sakteng Wildlife Sanctuary was gazetted in 2003 with the mandate to safeguard the rapidly degrading biodiversity of the easternmost part of the country (SWS 2016). It covers an area of 740.60km² and comprises three major habitat types from warm broadleaf, temperate, to alpine meadows, with elevation ranging from approximately 1,500 to 4,500 m (SWS 2016). It hosts a diversity of 41 *Rhododendron* species out of 46 recorded in the country, and is home to 39 mammal and 285 bird species (SWS 2016). Close to 5,000 people reside in 13 villages with 772 households in two 'gewogs' (Dzongkha: block), one each in Merak and Sakteng gewog (SWS 2016).

The temperature ranges from 5.41°C in winter to 27.75°C in summer (Gyeltshen 2010). The monthly rainfall between November and March is less than 50mm; it gradually increases from April onward to a maximum of 300.74mm rain falling in July (Gyeltshen 2010).

Our study was carried out in an area of 482.5km² in the Merak Range of Sakteng Wildlife Sanctuary (Fig. 1). Notable tree species in the study area are Bhutan Fir *Abies densa, Quercus, Magnolia campbellii, Acer,* Himalayan Birch *Betula utilis* and rhododendron shrubs.

MATERIALS AND METHODS

A total of six HCO ScoutGuard SG560C camera traps were deployed singly. They were all attached to trees 20–30 cm above ground and placed opportunistically along trails and ridge-lines to increase the probability of recording wildlife. No baits or lures were used. They were placed at least 2km away from the nearest human settlements and 500m away from areas used as pastures for livestock. The minimum distance between camera traps was kept at 300m. They were active for 24 hours and set to record only photographs with an interval of five seconds between consecutive photos. Coordinates and elevations of the camera trapping stations were recorded

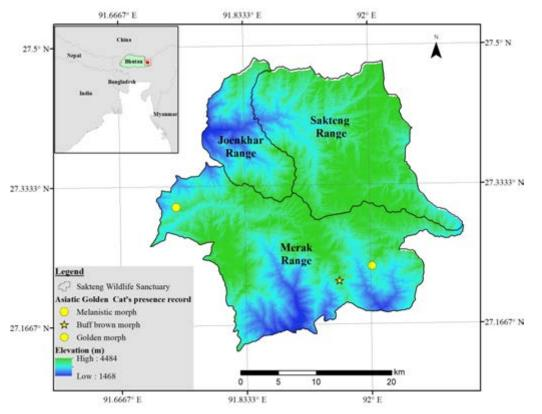


Figure 1. Study area in Sakteng Wildlife Sanctuary showing locations where Asiatic Golden Cats were recorded between July 2018 and February 2019.

using a GPS Garmin E-trex 30 device set to WGS 84 datum. Camera traps were checked once per month.

We define a notionally independent event as an interval of at least 30 minutes between consecutive photographs of the same individual Asiatic Golden Cat at the same camera trap location.

RESULTS

Camera traps were installed from 2 July 2018 to 15 February 2019 at six locations ranging in elevation from 3,000 to 3,700 m. Our total survey effort was 824 camera trap days, with cameras being operational for 224 days. Asiatic Golden Cats were recorded at three camera trap stations in 12 independent events (Table 1), showing three morphs (Images 1–4). They were all photographed in forests dominated by Bhutan Fir, during the day in eight independent events and by night in four independent events. The other three camera traps with no records of Asiatic Golden Cat were placed 100–150 m away from pastureland where herders stayed with their livestock.

DISCUSSION

The present camera trapping study in Sakteng Wildlife Sanctuary yielded the first records of the Asiatic Golden Cat in eastern Bhutan. Our results show that at least three morphs of the Asiatic Golden Cat inhabit the sanctuary's forest above 3,000m. Previous authors reported the occurrence of four morphs in Bhutan, namely golden, melanistic, spotted, and buff brown, which has also been called grey morph (Wang 2007; Jigme 2011; Lyngdoh et al. 2011; Chakraborty et al. 2013; Dhendup 2016; Dhendup et al. 2016). Vernes et al. (2015) reported all four morphs in the same study area in central Bhutan at elevations of 3,200–3,900 m in forest dominated by Bhutan Fir, Himalayan Birch, and Rhododendron. In contrast, Nijhawan et al. (2019) reported six morphs in Dibang Valley, Arunachal Pradesh, India: golden, cinnamon, grey, melanistic, spotted, and a dark patterned morph with tight rosettes. In Dibang Valley, however, the patterned morphs appeared to be more common than solid colour morphs above 3,000m (Nijhawan et al. 2019). An additional morph with streaking called watermarked has been reported in peninsular Malaysia (Gumal et al. 2014).

Most of the independent records of the Asiatic Golden Cat in our study area corroborate the foremost diurnal activity pattern of the species described by Mukherjee et al. (2019). In four of our 12 independent records, however, the cat was photographed at night. Similar records after dark and before sunrise were also obtained in central Bhutan (Vernes et al. 2015), in Dampa Tiger Reserve, India, (Gouda et al. 2016), in Myanmar (Than Zaw et al. 2014) and in peninsular Malaysia (Gumal et al. 2014).

The main threat to wildlife in Sakteng Wildlife Sanctuary appears to be increased developmental activities such as construction of roads and electric power transmission lines, which lead to habitat loss and fragmentation (SWS 2016). More than 85% of the people living in the sanctuary practice a semi-nomadic lifestyle and use forest areas as pasture for their livestock, mainly Yaks *Bos grunniens* (SWS 2016). Though poaching of Himalayan Goral and Musk Deer in the sanctuary has been reported in the past, this has decreased considerably due to regular monitoring and awareness raising activities carried out by the park officials. To date, poaching of Asiatic Golden Cat has not been reported in the sanctuary (SWS 2016). The impact of habitat fragmentation and development projects on the sanctuary's wildlife needs to be assessed.

The Asiatic Golden Cat is known to occur in Bhutan since autumn 2006 (Wang 2007). Yet, its habitat preferences and conservation needs in the country have not been studied to date. We therefore recommend

Date and time	Coordinates	Elevation (m)	Morph colour	Independent events	Wildlife recorded at this station
19.x.2018, 11.23h; 8.xii.2018, 11.39h; 11.xii.2018, 10.04h; 12.xii.2018, 19.50h	27.235°N, 92.001°E	3,340	Melanistic (Image 1)	4	Marbled Cat Pardofelis marmorata, Yellow- throated Marten Martes flavigula, Red Panda Ailurus fulgens, Dhole Cuon alpinus, Southern Red Muntjac Muntiacus muntjak, Himalayan Serow Capricornis thar
8.xi.2018, 08.32h; 9.xi.2018, 18.57h	- 27.218°N, 91.958°E	3,240	Buff brown (Image 2)	2	Southern Red Muntjac, Himalayan Goral Naemorhedus goral, Kalij Pheasant Lophura leucomelanos, Red Fox Vulpes vulpes
7.i.2019, 10.45h; 6.ii.2019, 08.12h			Golden (Image 3)	2	
16.xi.2018, 21.24h			Golden	1	
9.xii.2018, 09.43h	27.308°N, 91.741°E	3,698	Buff brown	1	Satyr Tragopan Tragopan satyra, Southern Red Muntjac, Assam Macaque Macaca assamensis
14.i.2019, 19.01h; 16.i.2019, 07.04h			Golden (Image 4)	2	Himalayan Goral, Himalayan Serow

Table 1. Details of Asiatic Golden Cats recorded in Sakteng Wildlife Sanctuary between July 2018 and February 2019.

First photographic evidence of Asiatic Golden Cat in Sakteng WS



Image 1. Melanistic morph of the Asiatic Golden Cat recorded at 3,340m on 11 December 2018. © Sakteng Wildlife Sanctuary.



Image 2. Buff brown morph of the Asiatic Golden Cat recorded at 3,240m on 8 November 2018. © Sakteng Wildlife Sanctuary.



Image 3. Golden morph of Asiatic Golden Cat recorded at 3,240m on 6 February 2019 © Sakteng Wildlife Sanctuary.



Image 4. Golden morph of Asiatic Golden Cat recorded at 3,698m on 16 January 2019. © Sakteng Wildlife Sanctuary.

comprehensive research focussed on the ecology of the Asiatic Golden Cat in Bhutan. The results will form a basis for developing a conservation action plan for the species in Sakteng Wildlife Sanctuary and other areas in the country.

REFERENCES

- Bashir, T., T. Bhattacharya, K. Poudyal & S. Sathyakumar (2011). Notable observations on the melanistc Asiatic Golden Cat (*Pardofelis temminckii*) of Sikkim, India. NeBIO 2(1): 1–4.
- Chakraborty, P., L. Hanpuia, T. Sharma, R. Chakraborty & T. Tapi (2013). First record of grey morph of Asiatic Golden Cat in Pakke Tiger Reserve, India. *Cat News* 59: 13.
- Chatterjee, P., K. Mondal, K. Chandra & B. Tripathy (2018). First photographic evidence of Asian Golden Cat *Catopuma temminckii* (Vigors & Horsfield, 1827) from Neora Valley National Park, central Himalayas, India. *Records of the Zoological Survey of India* 118(2): 128–132. https://doi.org/10.26515/rzsi/v118/i2/2018/121437

- Dhendup, T. (2016). Status of Asiatic Golden Cat *Catopuma temminckii* Vigors & Horsfield, 1827 (Carnivora: Felidae) in Bhutan. *Journal of Threatened Taxa* 8(4): 8698–8702. https://doi.org/10.11609/ jott.2560.8.4.8698-8702
- Dhendup, T. & R. Dorji (2018). Occurrence of six felid species outside protected areas in Bhutan. *Cat News* 67: 37–39.
- Dhendup, T., T. Tempa & N. Norbu (2016). Camera trap records of Asiatic Golden Cat at high altitudes in Bhutan. Cat News 64: 37–38.
- Ghimirey, Y. & P. Pal (2009). First camera trap image of Asiatic Golden Cat in Nepal. *Cat News* 51: 19.
- Gumal, M., A.B.M. Salleh, M.N. Yasak, L.S. Horng, B.P.Y. Lee, L.C. Pheng, H. Hamzah, D. Kong, D. Magintan, D.T.C. Yung, A.Z.B. Zalaluddin, A.B. Azmi, N.B. Khalid, T.P. Yen, V. Mufeng, F.C.F. Meng & S. Ng (2014). Small-medium wild cats of Endau Rompin Landscape in Johor, peninsular Malaysia. *Cat News* Special Issue 8: 10–18.
- **Gyeltshen, K. (2010).** Habitat analysis for Red Panda (*Ailurus fulgens*) in Sakteng Wildlife Sanctuary in Trashigang, Bhutan. Doctoral dissertation, University of Salzburg, Austria, 73pp.
- Gouda, J., J. Sethy & N. Chauhan (2016). First photo capture of Asiatic Golden Cat in Dampa Tiger Reserve, Mizoram, India. Cat News 64: 26–27.

- Jigme, K. (2011). Four colour morphs of and the altitudinal record for the Asiatic Golden Cat in Bhutan. *Cat News* 55: 12–13.
- Lyngdoh, S., M.K. Selvan, V.G. Gopi, B. Habib & M. Hazarika (2011). Sighting and first photograph of Asiatic Golden Cat in western Arunachal Pradesh. *Cat News*: 17–18.
- McCarthy, J., S. Dahal, T. Dhendup, T.N.E. Gray, S. Mukherjee, H., Rahman, P. Riordan, N. Boontua & D. Willcox (2015). *Catopuma temminckii*. The IUCN Red List of Threatened Species: e.T4038A97165437. Accessed on 07 November 2019. https://doi. org/10.2305/IUCN.UK.2015-4.RLTS.T4038A50651004.en
- Mukherjee, S., P. Singh, A.P. Silva, C. Ri, K. Kakati, B. Borah, T. Tapi, S. Kadur, P. Choudhary, S. Srikant, S. Nadig, R. Navya, M. Björklund & U. Ramakrishnan (2019). Activity patterns of the small and medium felid (Mammalia: Carnivora: Felidae) guild in northeastern India. *Journal of Threatened* Taxa 11(4): 13432–13447. https://doi.org/10.11609/jot.4662.11.4.13432-13447
- Nijhawan, S., I. Mitapo, J. Pulu, C. Carbone & J.M. Rowcliffe (2019). Does polymorphism make the Asiatic Golden Cat the most adaptable predator in the Eastern Himalayas? Ecology 100(10): e02768. https:// doi.org/10.1002/ecy.2768
- SWS (2016). Conservation Management Plan (2017–2027), Sakteng Wildlife Sanctuary, Department of Forests & Park Services, Royal Government of Bhutan, Trashigang, 127pp.
- Than Zaw, T. Myint, S. Htun, S.H.T. Po, K.T. Lat, M. Maung & A.J. Lynam (2014). Status and distribution of smaller cats in Myanmar. *Cat News Special Issue* 8: 24–30.
- Vernes, K., T. Sangay, R. Rajaratnam & R. Singye (2015). Social interaction and co-occurrence of colour morphs of the Asiatic Golden Cat, Bhutan. *Cat News* 62: 18–20.
- Wang, S.W. (2007). A rare morph of the Asiatic Golden Cat in Bhutan's Jigme Singye Wangchuck National Park. *Cat News* 47: 27–28.



Journal of Threatened Taxa | www.threatenedtaxa.org | 17 February 2020 | 12(2): 15267–15271 ISSN 0974-7907 (Online) | ISSN 0974-7893 (Print) PLATINUM

DOI: https://doi.org/10.11609/jott.5580.12.2.15267-15271

#5580 | Received 15 November 2019 | Final received 04 February 2020 | Finally accepted 10 February 2020



Jungle Cat Felis chaus Schreber, 1777 (Mammalia: Carnivora: Felidae) at high elevations in Annapurna Conservation Area, Nepal

Bikram Shrestha 100, Naresh Subedi 200 & Ram Chandra Kandel 300

¹Department of Biodiversity Research, Global Change Research Institute, Czech Academy of Sciences, Bělidla 4a, 60300 Brno, Czech Republic.

¹Institute of Environmental Studies, Faculty of Science, Charles University, Benátská 2, 12801 Praha 2, Czech Republic.

¹ Forum of Natural Resource Managers (FONAREM), Koteshwor, Surya Koth Marga, Kathmandu 44600, Nepal.

² National Trust for Nature Conservation, Godawari Sadak, Lalitpur 44700, Nepal,

³ Department of National Parks and Wildlife Conservation, Madan Bhandari Path Kathmandu 44600, Nepal.

¹ bikramone@gmail.com (corresponding author), ² nareshsubedi@gmail.com, ³ rckandel06@gmail.com

Abstract: To date, the Jungle Cat Felis chaus has been recorded in the lowlands and mid-hills in Nepal. Photographic evidence, however, is scarce, particularly in alpine habitat. Here we present the first photographic records of the Jungle Cat in an alpine habitat in Lower Mustang of the Annapurna Conservation Area, Nepal. It was recorded by camera traps at elevations of 3,000-3,100 m in 2014 and 2016 in 10 detections during 2,755 trap days. In July 2016, one individual was sighted at an elevation of 3,300m. The habitat of these records comprised riverbed, a poultry farm adjacent to agricultural land and shrubland of Juniper and Caragana species.

Keywords: Camera trap, alpine habitat, Himalayas, small wild cat

The Jungle Cat Felis chaus is usually associated with wetlands and open habitats across a wide geographic region extending from Egypt, western and central Asia, to southern and southeastern Asia (Nowell & Jackson 1996). In the Himalayan foothills, it has been recorded up to 2,400m (Nowell & Jackson 1996; Gray et al. 2016). In Nepal, it is considered to be widely distributed and

listed as Least Concern in the national Red List (Jnawali et al. 2011). Only a few authors, however, reported photographic records of the Jungle Cat in Nepal (Karki 2011; Pandey 2012; Lamichhane et al. 2014; Basnet et al. 2017). Ghimire et al. (2012) accounted of sightings by local people near settlements in the buffer zone of Makalu-Barun National Park below 2,560m, but provided only a photograph of a skin found in a village. Katuwal et al. (2018) listed it as occurring at elevations of 180–1,800m, but without photographic evidence. It was photographed at indeterminate elevations in the Himalayan foothills of Shivapuri–Nagarjun National Park (Pandey 2012). Basnet et al. (2017) reported Jungle Cats in an urban area in the Kathmandu Valley at around 1,400m. Records in the Terai lowlands range at 125–300 m (Karki 2011; Lamichhane et al. 2014).

6

Here, we present the first photographic records of the Jungle Cat obtained in an alpine habitat in Lower Mustang,

Editor: Angie Appel, Wild Cat Network, Bad Marienberg, Germany.

Date of publication: 17 February 2020 (online & print)

Citation: Shrestha. B., N. Subedi & R.C. Kandel (2020). Jungle Cat Felis chaus Schreber, 1777 (Mammalia: Carnivora: Felidae) at high elevations in Annapurna Conservation Area, Nepal. Journal of Threatened Taxa 12(2): 15267–15271. https://doi.org/10.11609/jott.5580.12.2.15267-15271

Copyright: © Shrestha et al. 2020. Creative Commons Attribution 4.0 International License. JoTT allows unrestricted use, reproduction, and distribution of this article in any medium by providing adequate credit to the author(s) and the source of publication.

Funding: Grantová Agentura České Republiky, Panthera, and Rufford Foundation.

Competing interests: The authors declare no competing interests.

Acknowledgements: We are grateful to the Department of National Parks and Wildlife Conservation (Nepal) and National Trust for Nature Conservation (Nepal) for permitting us to conduct this study at ACA. We thank GA CR (grant No. GB14-36098G), Panthera Sabin Snow Leopard Conservation Grant Program, and Rufford Foundation for supporting our research. We thank ACA staff and local people for their help in field work and The Cat Survival Trust for providing five camera traps. We also thank Angie Appel for identifying the species and reviewing earlier drafts of this manuscript. We appreciate constructive comments of three anonymous reviewers.



Annapurna Conservation Area, Nepal. This evidence was collected incidentally during a monitoring study targeting the Snow Leopard *Panthera uncia* and other predators.

STUDY AREA

The Annapurna Conservation Area (ACA) extends over 7,629km² in the central Himalaya and ranges in elevation from 790m to the peak of Annapurna I at 8,091m (Bhuju et al. 2007). Our study area inside ACA was located in Lower Mustang (LM) and Upper Manang (UM), stretching from 29.336°N in the north to 28.261°N in the south and from 83.476°E in the west to 84.426°E in the east. The study area of about 250km² included the remote valleys of Namu-Vrapsa, Lupra, Muktinath & Jhong in LM, and Proper Manang, Khangsar, Tilicho & Yak Kharka in UM (Figure 1). These are U-shaped valleys with broad ridges running northwest to southeast and covering alpine habitats at elevations of 2,500-4,700 m. Their exposure determines the natural vegetation. The cool, northfacing slopes are densely forested with Himalayan Pine Pinus wallichiana, Himalayan Fir Abies spectabilis, and Himalayan Birch *Betula utilis*, while only Juniper *Juniperus* bushes and some grasses thrive on the drier south-facing slopes, which have higher evaporation rates. These alpine valleys fall in the rain-shadow of the Annapurna Mountain Range, with a dry and cold climate. It is a transition zone between the moist, southern Himalayan slopes and the high deserts of Tibet (Ale et al. 2014; Shrestha et al. 2018).

The total annual precipitation is 1,099mm at 2,760m elevation in the northern rain shadow (Putkonen 2004). In the upper part above 3,000m, the rain shadow area of LM and UM receives an average rainfall of less than 260mm. The mean minimum monthly air temperature falls to -2.7° C in winter, while the maximum monthly air temperature reaches 26°C in summer (NTNC 2008; Koirala & Shrestha 2017). The maximum snow water equivalent increases from about 220mm at 3,000m to about 1,078mm at 4,400m (Putkonen 2004).

Snow Leopard, Leopard Panthera pardus, Wolf Canis lupus, Golden Jackal Canis aureus, Red Fox Vulpes vulpes, Eurasian Lynx Lynx lynx, and Pallas's Cat Otocolobus

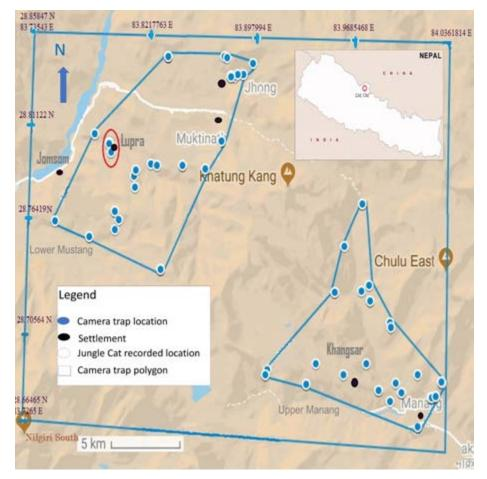


Figure 1. Study area in Lower Mustang and Upper Manang, Annapurna Conservation Area, Nepal.

Jungle Cat in Annapurna Conservation Area

manul were detected by camera trap surveys and scat DNA tests (Shrestha et al. 2018). Blue Sheep *Pseudois nayaur* and Himalayan Muskdeer *Moschus leucogaster* are the only wild ungulates in the study area (Shrestha et al. 2014, 2018); small mammals include Royle's Pika *Ochotona roylei*, Woolly Hare *Lepus oiostolus*, Siberian Weasel *Mustela sibirica*, Stone Marten *Martes foina*, rat species, and Sikkim Vole *Alticola sikkimensis* (Shrestha et al. 2018).

MATERIAL AND METHODS

For a survey on Snow Leopard and other predators, we deployed remotely-triggered camera traps (Bushnell, passive infrared detector Trophy Cam HD model no. 119676) along well-defined, narrow ridge-lines, valleys or adjacent to frequently scent-sprayed rocks and scrapes. The study area was divided into a grid of 4x4 km cells representing the probable average home range size of female Snow Leopards (Jackson 1996; Oli 1997). We placed 32-48 camera traps in 17 locations in LM and 17-20 in UM in 2014 and 2016 during two camera trapping sessions in each site, including dry (October-January) and wet seasons (June-August). In each location, we deployed one or two camera traps depending on the accessibility of locations; two camera traps were installed along trails and ridges, and one at places where Snow Leopards regularly spray on rocks. The duration of our field work was affected by heavy snow in October and November 2014.

The camera traps were placed 40–50 cm above ground, 2–3 m away from the anticipated path of the Snow Leopard, thus facilitating recording of both large and small mammals. The camera traps were active for 24 hours, and the interval between consecutive photographs was set to one second. They were checked approximately every seven to 10 days, and batteries were changed if necessary.

The GPS coordinates and elevation of the camera trap locations were recorded using a handheld device Garmin GPSMAP device. We identified photographs of recorded species using Baral & Shah (2008), and categorized the photographs of identifiable species into full images showing the whole body and partial images showing only part of the body. Photographs of the same species at the same locations taken an hour apart were considered as independent detections.

In 2016, one local person claimed that he frequently lost his chicken and pigeons from his poultry house in Lupra Village at 3,000m (Placemark #1 in Figure 2). Therefore, one camera trap was placed there for one month targeting the entrance of a poultry shed.

RESULTS

The total survey effort of 2,755 camera trap days comprised 735 days in the dry season of 2014 and 2,020 days in the wet season of 2016. This survey effort yielded 11,036 photographs of 15 wild mammals, one bird species and domestic animals. These photographs include 10 independent detections of a single Jungle Cat (Table 1). In 2014, a Jungle Cat was recorded in six detections with seven full and 18 half images (Image 1). In 2016, it was recorded in four detections with 10 full and 56 half images by the camera trap in Lupra Village (Image 2). A single Jungle Cat was sighted above Lupra Village at an elevation of 3,300m on 4 July 2016 in a shrubland dominated by tall *Juniper* and *Caragana* shrubs (Placemark #2 in Figure 2).

DISCUSSION

Our photographic records obtained at 3,000–3,100 m represent the highest elevations recorded for the species in Nepal. In the snow-free season, one individual moved up to an alpine shrubland at an elevation of 3,300m. The association of the Jungle Cat with shrublands and riverine habitats is well established (Gurung 1983; Mukherjee 1989; Nowell & Jackson 1996). The photographs taken at the entrance of a poultry shed in winter corroborate the observation that it seeks for prey close by human settlements (Ogurlu et al. 2010; Sanei et al. 2016), at least during the cold season.



Figure 2. Satellite view of the site where the Jungle Cat was recorded in a riverbed (# 1) on 16–18 December 2014 and sighted (# 2) on 04 July 2016.

Date and time	Location	Detections	Elevation	Habitat
16.xii.2014, 20.11h–21.25h; 17.xii.2014, 00.22h–01.00h; 18.xii.2014, 03.41h	28.803ºN, 83.791ºE	2 3 1	3,000m	Riverbed, about 50m far from Lupra Village
23.vi.2016, 02.15h–03.32h; 25.vi.2016, 07.04h–22.29h	28.819ºN, 83.791ºE	2 2	3,100m	Poultry farm in Lupra Village
04.vii.2016, 17.55h	28.794°N, 83.794°E	1 (sighted)	3,300m	Shrubland adjacent to agriculture land

Table 1. Details of independent detections of Jungle Cat between December 2014 and July 2016 in Lower and Upper Manang of the Annapurna Conservation Area.



Image 1. Jungle Cat recorded on 16–18 December 2014 in a riverbed at an elevation of 3,000m in Lupra. © Bikram Shrestha and Gyurmi Gurung.

Image 2. Jungle Cat recorded on 23 June 2016 at a poultry farm at an elevation of 3,100m in Lupra. © Bikram Shrestha and Gyurmi Gurung.

Pocock (1939) accounted of Jungle Cat skins collected in the Indian Himalayas up to elevations of around 2,400m. Sathyakumar et al. (2011) reported its presence at between 1,750m and 3,950m in Khangchendzonga Biosphere Reserve, Sikkim. In Nepal, it was recorded at lower elevations by camera traps in Shivapuri–Nagarjun National Park (Pandey 2012), and in Chitwan National Park (Karki 2011; Lamichhane et al. 2014). These two protected areas harbour temperate and subtropical to tropical bio-climatic zones, respectively (Bhuju et al. 2007). In Chitwan National Park, it inhabits grasslands and forest fringes (Gurung 1983).

Most of our photographic records of the Jungle Cat in the vicinity of Lupra Village were obtained after dark and by night. We, therefore, assume that it hides farther away from the village during the day. It has, however, also been observed by day in India and Iran (Kalle et al. 2013; Sanei et al. 2016).

Little is known about the ecology of the Jungle Cat in Nepal due to lack of targeted studies; only ad-hoc presence records and incidental sightings are available. Basnet et al. (2017) reported five incidents of Jungle Cats being chased by free-ranging dogs, and two Jungle Cats being killed in an urban area at the Pulchowk Engineering Campus in the Kathmandu Valley.

The diet of the Jungle Cat has only been studied in India's Sariska Tiger Reserve in Rajasthan, where small mammals, rodents and birds constituted its main prey (Mukherjee et al. 2004). The authors concluded that one Jungle Cat eats up to 7,300 rodents per year. We, therefore, assume that Royle's Pika, Woolly Hare, rat species and Sikkim Vole are among the potential prey species of the Jungle Cat in our study area. As suggested by Mukherjee et al. (2004), its protection has economic benefits for farmers, as it contributes to controlling rodents in agricultural environments.

At present, it remains unclear whether the Jungle Cat observed in our study area is a rare wanderer to the remote Lupra Valley. Local people in neighbouring valleys did not indicate a sighting of a Jungle Cat.

Jungle Cat in Annapurna Conservation Area

Further research is needed on the adaptive capability of the Jungle Cat to alpine environments.

REFERENCES

- Ale, S.B., B. Shrestha & R. Jackson (2014). On the status of Snow Leopard Panthera uncia (Schreber 1775) in Annapurna, Nepal. Journal of Threatened Taxa 6(3): 5534–5543. https://doi. org/10.11609/JoTT.o3635.5534-43
- Baral, H.S. & K. Shah (2008). Wild mammals of Nepal. Himalayan Nature, Kathmandu. 188pp.
- Basnet H., S. Gurung, A. Kunwar & H.B. Katuwal (2017). Jungle Cats are threatened by free-ranging urban dogs. Cat News 66: 20–21.
- Bhuju, U.R., P.R. Shakya, T.B. Basnet & S. Shrestha (2007). Nepal Biodiversity Resource Book. Protected Areas, Ramsar Sites, and World Heritage Sites. International Centre for Integrated Mountain Development, Ministry of Environment, Science and Technology, in cooperation with United Nations Environment Programme, Regional Office for Asia and the Pacific, Kathmandu, 128pp.
- Ghimirey, Y., B. Ghimire, P. Pal, V. Koirala, R. Acharya, B.V. Dahal & A. Appel (2012). Status of felids in Makalu-Barun National Park, Nepal. *Cat News* 56: 23–26.
- Gray, T.N.E., R.J. Timmins, D. Jathana, J.W. Duckworth, H. Baral & S. Mukherjee (2016). *Felis chaus*. The IUCN Red List of Threatened Species 2016: e.T8540A50651463. Downloaded 25 September 2019. https://doi.org/10.2305/IUCN.UK.2016-2.RLTS.T8540A50651463. en
- Gurung, K.K. (1983). Heart of the Jungle. The Wildlife of Chitwan. André Deutsch, London, 197pp.
- Jackson, R.M. (1996). Home range, movements and habitat use of Snow Leopard (Uncia Uncia) in Nepal. PhD Thesis, University of London (External Programme), London, United Kingdom, 233pp.
- Jnawali, S.R., H.S. Baral, S. Lee, K.P. Acharya, G.P. Upadhyay, M. Pandey, R. Shrestha, D. Joshi, B.R. Laminchhane, J. Griffiths, A.P. Khatiwada, N. Subedi & R. Amin (compilers) (2011). The Status of Nepal Mammals: The National Red List Series. Department of National Parks and Wildlife Conservation, Kathmandu, Nepal, 276pp.
- Kalle, R., T. Ramesh, Q. Qureshi & K. Sankar (2013). The occurrence of small felids in Mudumalai Tiger Reserve, Tamil Nadu, India. Cat News 58: 32–35.
- Karki, J.B. (2011). Distribution of some small cats in Chitwan National Park, pp. 11–15. In: Dahal S. & S. Thapa (eds.). *Proceedings of Second Seminar on Small Mammals Issues*. Small Mammals Conservation and Research Foundation, New Baneshwor, Kathmandu, Nepal, 85pp.

- Katuwal, H., H. Sharma, P.J. Shaner, R. Gurung, V. Thapa, T. Magar, T. Gurung, K. Parajuli, M.B Gurung, H. Basnet, S. Koirala, M. Ghimire, S.K. Yadav, J. Belant & K. Shah (2018). Updating spatial information of 27 mammal species in Nepal. *Journal of Animal and Plant Sciences* 28(6): 1735–1745.
- Koirala, A. & K.B. Shrestha (2017). Effects of climate change on the livestock population in Mustang District, Nepal. Asian Journal of Agriculture and Development 14: 37–49.
- Lamichhane, B.R., M. Dhakal, N. Subedi & C.P. Pokheral (2014). Clouded Leopard co-exist with other five felids in Chitwan National Park, Nepal. *Cat News* 61: 30–32.
- Mukherjee, S. (1989). Ecological separation of four sympatric carnivores in Keoladeo Ghana National Park, Bharatpur, Rajasthan, India. Saurashtra University, Rajkot, 88pp.
- Mukherjee, S., S.P. Goyal, A.J.T. Johnsingh & M.R.P.L. Pitman (2004). The importance of rodents in the diet of Jungle Cat (*Felis chaus*), Caracal (*Caracal caracal*) and Golden Jackal (*Canis aureus*) in Sariska Tiger Reserve, Rajasthan, India. *Journal of Zoology* 262: 405–411.
- Nowell, K. & P. Jackson (1996). Jungle Cat, Felis chaus Schreber, 1777, pp. 83–85. In: Wild Cats. Status Survey and Conservation Action Plan. IUCN/SSC Cat Specialist Group, Gland, Switzerland, 421pp.
- NTNC (2008). Sustainable Development Plan Mustang (2008–2013). National Trust for Nature Conservation, Kathmandu, Nepal, 90pp.
- Ogurlu, I., E. Gundogdu & I.C. Yildirim (2010). Population status of Jungle Cat (*Felis chaus*) in Egirdir Lake, Turkey. *Journal of Environmental Biology* 31(1): 179–183.
- Oli, M.K. (1997). Winter home range of Snow Leopards in Nepal. Mammalia 61: 355–360.
- Pandey, B.P. (2012). Clouded leopard in Shivapuri Nagarjun National Park, Nepal. Cat News 57: 24–25.
- Pocock, R.I. (1939). Felis chaus Güldenstädt. The Jungle Cat. Pp 290– 305. In: The Fauna of British India, including Ceylon and Burma. Mammalia – Volume 1. Taylor and Francis Ltd., London, 572pp.
- Putkonen, J.K. (2004). Continuous snow and rain data at 500 to 4400 m altitude near Annapurna, Nepal, 1999–2001. Arctic, Antarctic, and Alpine Research 36: 244–248.
- Sanei, A., M. Mussavi, K. Rabie, M.S. Khosravi, L. Julaee, F. Gudarzi, B. Jaafari & M. Chalani (2016). Distribution, characteristics and conservation of the Jungle Cat in Iran. *Cat News* Special Issue 8: 51–55.
- Sathyakumar, S., T. Bashir, T. Bhattacharya & K. Poudyal (2011). Assessing mammal distribution and abundance in intricate eastern Himalayan habitats of Khangchendzonga. *Mammalia* 75(2011): 257–268.
- Shrestha, B., L. Aihartza & P. Kindlmann (2018). Diet and prey selection by Snow Leopards in the Nepalese Himalayas. *PLoS ONE* 13(12): 1–18. https://doi.org/10.1371/-journal.pone.0206310
- Shrestha, B., S. Ale, R. Jackson, N. Thapa, L.P. Gurung, S. Adhikari, L. Dangol, B. Basnet, N. Subedi & M. Dhakal (2014). Nepal's first Pallas's Cat. Cat News 60: 23–24.



 Journal of Threatened Taxa | www.threatenedtaxa.org | 17 February 2020 | 12(2): 15272–15275

 ISSN 0974-7907 (Online) | ISSN 0974-7893 (Print)
 PLAT

 DOI: https://doi.org/10.11609/jott.5484.12.1.15272-15275
 OPEN

#5484 | Received 21 October 2019 | Final received 18 January 2020 | Finally accepted 29 January 2020



N O T E

Record of a 10-year old European Wildcat *Felis silvestris silvestris* Schreber, 1777 (Mammalia: Carnivora: Felidae) from Mt. Etna, Sicily, Italy

Stefano Anile 100, Sebastien Devillard 200, Clayton Kent Nielsen 300 & Mario Lo Valvo 400

^{1,3} Cooperative Wildlife Research Laboratory, University of Southern Illinois, Carbondale 62901, USA.
 ² Université Claude Bernard Lyon 1, CNRS, Laboratoire de Biométrie et Biologie Evolutive, F-69100, Villeurbanne, France.
 ⁴ Laboratorio di Zoologia applicata, Dipartimento STEBICEF, University of Palermo, 90123, Palermo, Italy.
 ¹ stefanoanile@yahoo.it (corresponding author), ² sebastien.devillard@univ-lyon1.fr, ³ kezo92@siu.edu, ⁴ mario.lovalvo@unipa.it

Information on longevity is key to the understanding of population biology of a species (Healy et al. 2014) and is being collected by researchers across taxa (Cutler 1979; Wilkinson & South 2002; De Magalhaes & Costa 2009; Gonzalez-Lagos et al. 2010; Tidiere et al. 2016). Longevity data of wildlife can be collected through long-term monitoring programs (Smith et al. 2017), but is often difficult to apply to rare and elusive species, such as small carnivores. Alternatively, longevity data can also be collected both from dead animals by using cementum annuli to estimate the age of death (Kamler & Macdonald 2006) and from species held in captivity, although it is well-known that captive animals generally live longer than those in the wild (Ricklefs & Cadena 2007; Tidiere et al. 2016).

Within the Felidae there is a consistent bias in the scientific community to study larger species rather than smaller ones (Brodie 2009; Macdonald et al. 2010; Anile & Devillard 2015, 2018), and hence scientific data on life history traits for smaller species are lacking. Given the aforementioned constraints, knowledge of longevity of small carnivores in the wild is rare. To our knowledge, the only longevity study of European Wildcats is that of

Hartmann (2005) in Switzerland, where captive animals attained 12–16 years of age. Here we report our recent finding of a European Wildcat recaptured by camera traps after nine years on Mt. Etna in Sicily, Italy.

Our study area was located on Mt. Etna in Sicily, Italy (Fig. 1A), the highest active volcano in Europe and a World Heritage Site by UNESCO in 2013 (UNESCO World Heritage Center 2019). Extensive descriptions of our study area are reported elsewhere (Anile et al. 2014, 2019).

We have been using camera traps to survey the Wildcat population on Mt. Etna since 2006 (Anile et al. 2009, 2010, 2012a,b, 2014, 2019). Extensive details about the methods and materials used in the surveys related to the present study are reported in Anile et al. (2012b) (Fig. 1B) and in Anile et al. (2019). With respect to the methods reported in Anile et al. (2019), the 2018 survey was conducted from 30 May 2018 to 14 November 2018, with fewer cameras (n = 76 across seven line transects) and with a reduced trap-days effort (n = 1,985) due to the reduced availability of camera traps (Fig. 1B).

In the first photograph dated 26 May 2009 (Image

Editor: Angie Appel, Wild Cat Network, Bad Marienberg, Germany.	
---	--

Date of publication: 17 February 2020 (online & print)

Citation: Anile, S., S. Devillard, C.K. Nielsen & M.L. Valvo (2020). Record of a 10-year old European Wildcat *Felis silvestris silvestris* Schreber, 1777 (Mammalia: Carnivora: Felidae) from Mt. Etna, Sicily, Italy. *Journal of Threatened Taxa* 12(2): 15272–15275. https://doi.org/10.11609/jott.5484.12.2.15272-15275

Copyright: © Anile et al. 2020. Creative Commons Attribution 4.0 International License. JoTT allows unrestricted use, reproduction, and distribution of this article in any medium by providing adequate credit to the author(s) and the source of publication.

Funding: This research was funded by Etna Park.

Competing interests: The authors declare no competing interests.



Acknowledgements: SA thanks Dr. Michele Leonardi and Dr. Rosa Spampinato (Etna Park officers) for making this study feasible. SA also thanks Dr. Luigi Piccinini and Maurizio Pennisi from the "Ripartizione Faunistico Venatoria di Catania" for providing the cameras used in this study. We also thank three anonymous reviewers for their useful comments which have improved a first version of this manuscript. Lastly, we all thank Marisa Mazzaglia, former president of Etna Park, for supporting this wildcat research without any hesitation.

European Wildcat from Mt. Etna

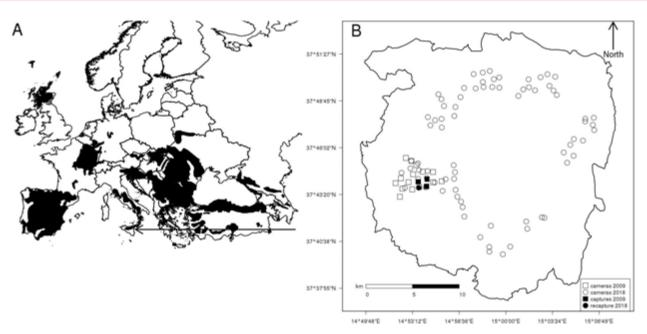


Figure 1. The location of Mt. Etna (A) and European Wildcat distribution range. The inset (B) shows the study area with camera stations used during the 2009 and 2018 surveys.



Image 1. A & B—European Wildcat photographed at Mt. Etna on 26 May and 15 June 2009 | C—European Wildcat photographed at Mt. Etna on 10 June 2018. © Stefano Anile.

1A) this Wildcat was clearly identifiable by the absence of the typical black-tipped tail of the European Wildcat (Ragni & Possenti 1996); its tail showed only a clear white ring (Image 1B). In addition, the shape of the dorsal stripe aided to confirm its recapture. During the same survey, two additional photographs of this individual were obtained at two other camera stations. Collectively, three photographs at three neighbouring camera stations were recorded. During the camera trapping survey conducted in 2018, this individual Wildcat was recaptured on 10 June 2018 at one camera station (Image 1C), relatively near to where it was captured during the 2009 survey. The mean distance from the other camera stations where it was previously recorded was 960m. The time between the first and last photograph was 3,302 days (9.04 years). Hence, the likely minimum age of this individual at the time of recapture must have been at least 10 years.

Camera trapping has greatly increased our scientific knowledge on many cat species worldwide. Indeed, many central topics for the proper management of Felidae have been investigated, such as population density estimation (Anile et al. 2014), habitat selection (Lesmeister et al. 2015; Anile et al. 2019), population dynamics (Karanth et al. 2006; Sharma et al. 2014; Duangchantrasiri et al. 2015; Majumder et al. 2017), and adult sex ratio (Anile & Devillard 2018). Furthermore, recent years have seen an increased collaboration among researchers for sharing camera trapping data, and hence the investigation of ecological patterns at larger scales, i.e., across study areas (Steenweg et al. 2017; Davis et al. 2018; Khwaja et al. 2019).

The Wildcat population dwelling on Mt. Etna has been extensively (n = 41 individuals from 2010–2018) screened for detecting hybridization with Domestic Cats *Felis catus*, but no evidence of hybridization has been detected in this population (Mattucci et al. 2013; Anile et al. 2014, 2019). Hence, we consider more likely that a mutilation occurred at the end of the tail, which was also shorter than the normal size, ~30cm, that caused the loss of the black tip, rather than considering this anomaly in the typical Wildcat marking system pattern due to hybridization.

The Wildcat we recaptured after nine years was surely not a kitten at the time of the first capture, hence we think that 10 years is the minimum reasonable age estimation for this individual. This age estimate still lies at the lower range when compared to ages of captive Wildcats ranging from 12–16 years studied by Hartmann (2005).

Long-term camera trapping studies have been conducted on Tigers *Panthera tigris* and Ocelots *Leopardus pardalis*, however, the maximum ages attained were not reported (Karanth et al. 2006; Duangchantrasiri et al. 2015; Majumder et al. 2017; Satter et al. 2019). On the contrary, Harmsen et al. (2017) reported a maximum age of 14 and 13 years for male and female Jaguars *Panthera onca*, respectively. When comparing the maximum age we recorded with the few other longevity records of cat species from the wild (Hunter 2015), we note that our estimate is considerably high, but still within the range of those reported for the species, especially when considering the small body mass (3.7–4.9 kg; Johnson et al. 2017) of the European Wildcat.

The longevity of an individual European Wildcat might be influenced to some extent by local circumstances, e.g., absence of natural predators and widespread refuges as in our study area. In general, longevity is also shaped by ecological traits such as body mass (Healy et al. 2014), with larger species living longer than smaller ones. Long-term monitoring using camera traps can help understand patterns, which cannot be detected when using a small window in time, but this would require a more sustainable support from funding agencies as the costs involved with this kind of studies are certainly higher than surveys running over a shorter period.

References

- Anile, S & S. Devillard (2015). Study design and body mass influence RAIs from camera trap studies: evidence from the Felidae. *Animal Conservation* 19(1): 35–45. https://doi.org/10.1111/acv.12214
- Anile, S. & S. Devillard (2018). Camera-trapping provides insights into adult sex ratio variability in felids. *Mammal Review* 48(3): 168–179. https://doi.org/10.1111/mam.12120
- Anile, S., B. Ragni, E. Randi, F. Mattucci & F. Rovero (2014). Wildcat population density on the Etna volcano, Italy: a comparison of density estimation methods. *Journal of Zoology* 293(4): 252–261. https://doi.org/10.1111/jzo.12141
- Anile, S., C. Arrabbito, M.V. Mazzamuto, D. Scornavacca & B. Ragni (2012a). A non-invasive monitoring on European Wildcat (*Felis silvestris silvestris* Schreber, 1777) in Sicily using hair trapping and camera trapping: does scented lure work? *Hystrix Italian Journal of Mammalogy* 23(2): 45–50. https://doi.org/:10.4404/ hystrix-23.2-4657
- Anile, S., C. Amico & B. Ragni (2012b). Population density estimation of the European Wildcat (*Felis silvestris*) in Sicily using camera trapping. *Wildlife Biology in Practice* 8(1): 1–12. https://doi. org/10.2461/wbp.2012.8.1
- Anile, S., L. Bizzarri & B. Ragni (2009). Camera trapping the European Wildcat (*Felis silvestris silvestris*) in Sicily (southern Italy): preliminary results. *Hystrix: Italian Journal of Mammalogy* 20(1): 55–60. https:// doi.org/10.4404/hystrix-20.1-4433
- Anile, S., L. Bizzarri & B. Ragni (2010). Estimation of European Wildcat population size in Sicily (Italy) using camera trapping and capture– recapture analyses. *Italian Journal of Zoology* 77(2): 241–246. https://doi.org/10.1080/11250000903419731
- Anile, S., S. Devillard, B. Ragni, F. Rovero, F. Mattucci & M. Lo Valvo (2019). Habitat fragmentation and anthropogenic factors affect Wildcat (*Felis silvestris silvestris*) occupancy and detectability on Mt. Etna. Wildlife Biology 2019(1): 1–13. https://doi.org/10.2981/ wlb.00561
- Brodie, J.F. (2009). Is research effort allocated efficiently for conservation? Felidae as a global case study. *Biodiversity Conservation* 18: 2927–2939. https://doi.org/10.1007/s10531-009-9617-3
- Cutler, R.G. (1979). Evolution of longevity in ungulates and carnivores. Gerontology 25: 69–86.
- Davis, C.L., L.N. Rich, Z.J. Farris, M.J. Kelly, M.S. Di Bitetti, Y. Di Blanco, S. Albanesi, M.S. Farhadinia, N. Gholikhani, S. Hamel, B.J. Harmsen, C. Wultsch, M.D. Kane, Q. Martins, A.J. Murphy, R. Steenweg, S. Sunarto, A. Taktehrani, K. Thapa, J.M. Tucker, J. Whittington, F.A. Widodo, N.G. Yoccoz & D.A.W. Miller (2018). Ecological correlates of the spatial co-occurrence of sympatric mammalian carnivores worldwide. *Ecology Letters* 21(9): 1401– 1412. https://doi.org/10.1111/ele.13124
- De Magalhaes, J.P. & J. Costa (2009). A database of vertebrate longevity records and their relation to other life-history traits. *Journal of Evolutionary Biology* 22: 1770–1774. https://doi. org/10.1111/j.1420-9101.2009.01783.x
- Duangchantrasiri, S., M. Umponjan, S. Simcharoen, A. Pattanavibool, S. Chaiwattana, S. Maneerat, N.S. Kumar, D. Devcharan Jathanna, A. Srivathsa & K.U. Karanth (2015). Dynamics of a low-density Tiger population in Southeast Asia in the context of improved law enforcement. *Biological Conservation* 30(3): 639–648. https://doi. org/10.1111/cobi.12655
- Gonzalez-Lagos, C., D. Sol & S.M. Reader (2010). Large-brained mammals live longer. *Journal of Evolutionary Biology* 23: 1064– 1074. https://doi.org/10.1111/j.1420-9101.2010.01976.x
- Harmsen, B.J., R.J. Foster, E. Sanchez, C.E. Gutierrez-Gonzalez, S.C. Silver, L.E.T. Ostro, M.J. Kelly, E. Kay & H. Quigley (2017). Long term monitoring of Jaguars in the Cockscomb Basin Wildlife Sanctuary, Belize. implications for camera trap studies of carnivores. *PLoS ONE* 12(6): e0179505. https://doi.org/ 10.1371/journal.pone.0179505
- Hartmann, M. (2005). Reproduction and behaviour of European Wildcats in species-specific enclosures, 13pp. In: Herrmann, M.

(ed). Symposium: Biology and conservation of the European Wildcat (*Felis silvestris silvestris*), Germany, January 21st–23rd 2005. Öko-Log, Parlow, Germany, 44pp.

- Healy, K., T. Guillerme, S. Finlay, A. Kane, S.B.A. Kelly, D. McClean, D.J. Kelly, I. Donohue, A.L. Jackson & N. Cooper (2014). Ecology and mode-of-life explain lifespan variation in birds and mammals. *Proceedings of the Royal Society B* 281: 20140298. http://doi. org/10.1098/rspb.2014.0298
- Hunter, L. (Ed.) (2015). Wild Cats of the World. Bloomsbury, London, New York, 240pp.
- Johnson, P.J., M.J. Noonan, A.C. Kitchener, L.A. Harrington, C. Newman & D.W. Macdonald (2017). Rensching cats and dogs: feeding ecology and fecundity trends explain variation in the allometry of sexual size dimorphism. *Royal Society Open Science* 4(6): 170453. http://doi.org/10.1098/rsos.170453
- Kamler, J.F. & D.W. Macdonald (2006). Longevity of a wild Bat-eared Fox. South African Journal of Wildlife Research 36(2): 199–200.
- Karanth, K.U., J.D. Nichols, N.S. Kumar & J.E. Hines (2006). Assessing Tiger population dynamics using photographic capturerecapture sampling. *Ecology* 87(11): 2925–2937. https://doi. org/10.1890/0012-9658(2006)87[2925:ATPDUP]2.0.CO.2
- Khwaja, H., C. Buchan, O.R. Wearn, L. Bahaa-el-din, D. Bantlin, H. Bernard, R. Bitariho, T. Bohm, J. Borah, J. Brodie, W. Chutipong, B. du Preez, A. Ebang-Mbele, S. Edwards, E. Fairet, J.L. Frechette, A. Garside, L. Gibson, A. Giordano, G.V. Gopi, A. Granados, S. Gubbi, F. Harich, B. Haurez, R.W. Havmoller, O. Helmy, L.A. Isbell, K. Jenks, R. Kalle, A. Kamjing, D. Khamcha, C. Kiebou-Opepa, M. Kinnaird, C. Kruger, A. Laudisoit, A. Lynam, S.E. Macdonald, J. Mathai, J.M. Sienne, A. Meier, D. Mills, J. Mohd-Azlan, Y. Nakashima, H.C. Nash, D. Ngoprasert, A. Nguyen, T. O'Brien, D. Olson, C. Orbell, J. Poulsen, T. Ramesh, D. Reeder, R. Reyna, L.N. Rich, J. Rode-Margono, F. Rovero, D. Sheil, M.H. Shirley, K. Stratford, N. Sukumal, S. Suwanrat, N. Tantipisanuh, A. Tilker, T. Van Berkel, L.K. Van der Weyde, M. Varney, F. Weise, I. Wiesel, A. Wilting, S.T. Wong, C. Waterman & D.W.S. Challender (2019). Pangolins in global camera trap data: implications for ecological monitoring. Global Ecology and Conservation 20: e00769. https://doi.org/10.1016/j.gecco.2019. e00769
- Lesmeister, D.B., C.K. Nielsen, E.M. Schauber & E.C. Hellgreen (2015). Spatial and temporal structure of a mesocarnivore guild in Midwestern North America. *Wildlife Monographs* 191: 1–61. https://doi.org/10.1002/wmon.1015
- Macdonald, D.W., A.J. Loveridge & K. Nowell (2010). Dramatis personae: an introduction to the wild felids. Pp. 3–58 in: Macdonald, D.W. & A.J. Loveridge (eds.). *The Biology and Conservation of Wild Felids*. Oxford University Press, Oxford, 783pp.

- Majumder, A., Q. Qureshi, K. Sankar & A. Kumar (2017). Long-term monitoring of a Bengal Tiger (*Panthera tigris tigris*) population in a human-dominated landscape of central India. *European Journal* of Wildlife Research 63(1): 1–11. https://doi.org/10.1007/s10344-016-1070-5
- Mattucci, F, R. Oliveira, L. Bizzarri, F. Vercillo, S. Anile, B. Ragni, L. Lapini, A. Sforzi, P.C. Alves, L.A. Lyons & E. Randi (2013). Genetic structure of Wildcat (*Felis silvestris*) populations in Italy. *Ecology and Evolution* 3: 2443–2458. https://doi.org/10.1002/ece3.569
- Ragni, B. & M. Possenti (1996). Variability of coat-colour and markings system in *Felis silvestris*. Italian Journal of Zoology 63: 285–292.
- Ricklefs, R.E. & C.D. Cadena (2007). Lifespan is unrelated to investment in reproduction in populations of mammals and birds in captivity. *Ecology Letters* 10: 867-875. https://doi.org/10.1111/j.1461-0248.2007.01085.x
- Satter, C.B., B.C. Augustine, B.J. Harmsen, R.J. Foster, E.E. Sanchez, C. Wultsch, M. Davis & M.J. Kelly (2019). Long-term monitoring of Ocelot densities in Belize. *Journal of Wildlife Management* 83(2): 283–294. https://doi.org/10.1002/jwmg.21598
- Sharma, K., R. Bayrakcismith, L. Tumursukh, O. Johansson, P. Sevger, T. McCarthy & C. Mishra (2014). Vigorous dynamics underlie a stable population of the endangered Snow Leopard Panthera uncia in Tost mountains, south Gobi, Mongolia. PLoS ONE 9(7): e101319. https://doi.org/10.1371/journal.pone.0101319
- Smith, J.E., K.D.S. Lehmann, T.M. Montgomery, E.D. Strauss & K.E. Holekamp (2017). Insights from long-term field studies of mammalian carnivores. *Journal of Mammalogy* 98(3): 631–641. https://doi.org/10.1093/jmammal/gyw194
- Steenweg, R., M. Hebblewhite, R. Kays, J. Ahumada, J.T. Fisher, C. Burton, S.E. Townsend, C. Carbone, J.M. Rowcliffe, J. Whittington, J. Brodie, J.A. Royle, A. Switalski, A.P. Clevenger, N. Heim & L.N. Rich (2017). Scaling-up camera traps: monitoring the planet's biodiversity with networks of remote sensors. *Frontiers in Ecology* and Environment 15(1): 26–34. https://doi.org/10.1002/fee.1448
- Tidiere, M., J.M. Gaillard, V. Berger, D.W.H. Muller, L.B. Lackey, O. Gimenez, M. Clauss & J.F. Lemaitre (2016). Comparative analyses of longevity and senescence reveal variable survival benefits of living in zoos across mammals. *Scientific Reports* 6: 36361. https://doi. org/10.1038/srep36361
- UNESCO World Heritage Center (2019). United Nations World Heritage List: Mount Etna. Electronic version at https://whc.unesco.org/en/ list/1427 accessed on 6 January 2020.
- Wilkinson, G.S. & J.M. South (2002). Life history, ecology and longevity in bats. Aging Cell 1: 124–131



Journal of Threatened Taxa | www.threatenedtaxa.org | 17 February 2020 | 12(2): 15276–15278 ISSN 0974-7907 (Online) | ISSN 0974-7893 (Print) PLATI

DOI: https://doi.org/10.11609/jott.5392.12.2.15276-15278

PLATINUM OPEN ACCESS



#5392 | Received 06 September 2019 | Final received 03 December 2019 | Finally accepted 28 January 2020

Filling a gap in Andean Cat *Leopardus jacobita* (Cornalia, 1865) (Mammalia: Carnivora: Felidae) distribution range: new record in La Rioja province, Argentina

Cintia Gisele Tellaeche ¹⁽⁰⁾, María de las Mercedes Guerisoli ²⁽⁰⁾, Constanza Napolitano ³⁽⁰⁾, Dante Luis Di Nucci ⁴⁽⁰⁾& Juan Ignacio Reppucci ⁵⁽⁰⁾

¹ Alianza Gato Andino; Centro de Estudios Territoriales Ambientales y Sociales (CETAS), Universidad Nacional de Jujuy, Alberdi 47, San Salvador de Jujuy, Argentina.

² Grupo de Genética y Ecología en Conservación y Biodiversidad, División Mastozoología, Museo Argentino de Ciencias Naturales "Bernardino Rivadavia", Av. Angel Gallardo 470, Buenos Aires, Argentina.

³ Departamento de Ciencias Biológicas y Biodiversidad, Universidad de Los Lagos, Av. Fuchslocher 1305, Osorno, Chile; Instituto de Ecología y Biodiversidad (IEB), Santiago, Chile; Alianza Gato Andino.

⁴ Fundación de Historia Natural Félix de Azara - Hidalgo 775, 7mo piso, Ciudad Autónoma de Buenos Aires, Argentina.
⁵ Alianza Gato Andino; Consejo Nacional de Investigaciones Científicas y Técnicas (CONICET), Administración de Parques Nacionales-Delegación Noroeste (APN-DRNOA), Santa Fé 23, Salta, Argentina.

¹ cintiatellaeche@gmail.com, ² mariadelasmercedesguerisoli@gmail.com, ³ constanza.napolitano@ulagos.cl, ⁴ dinuccidante@gmail.com,

⁵ juanreppucci@gmail.com (corresponding author)

The Andean Cat *Leopardus jacobita* is one of the least known felids in South America (AGA 2011; Hunter 2015). Its distribution is restricted to arid regions of the High Andes of Argentina, Bolivia, Chile, Peru and a portion of the Patagonian steppe in Argentina. It is classified as Endangered by the IUCN (Villalba et al. 2016). Main threats for this species, evaluated and categorized by the Andean Cat Alliance (2011), are habitat loss and degradation, opportunistic and traditional hunting and reduction of prey populations.

In 1998, all our understanding of Andean Cat was based on only 18 museum specimens. During the last

20 years, knowledge about the species has increased greatly. Andean Cat diet, distribution, habitat use, population density, activity patterns, genetic structure and some other aspects have been studied in several areas across its range. Many aspects of its ecology and biology, however, remain unknown (Walker et al. 2007; Napolitano et al. 2008; Lucherini et al. 2009; Reppucci et al. 2011). Basic knowledge on the distribution of the species has improved in the past few years because of new data. In 2006, a new record expanded the range 500km south, and four years later, another record expanded it another 150km south to a new ecoregion

Editor: Angie Appel, Wild Cat Network, Bad Marienberg, Germany.

Date of publication: 17 February 2020 (online & print)

Citation: Tellaeche, C.G., M. de las Mercedes Guerisoli, C. Napolitano, D.L. Di Nucci & J.I. Reppucci (2020). Filling a gap in Andean Cat *Leopardus jacobita* (Cornalia, 1865) (Mammalia: Carnivora: Felidae) distribution range: new record in La Rioja province, Argentina. *Journal of Threatened Taxa* 12(2): 15276–15278. https://doi.org/10.11609/jott.5392.12.2.15276–15278

Copyright: © Tellaeche et al. 2020. Creative Commons Attribution 4.0 International License. JoTT allows unrestricted use, reproduction, and distribution of this article in any medium by providing adequate credit to the author(s) and the source of publication.

Funding: Andean Cat Global Genetics Project (Andean Cat Alliance), Wildlife Conservation Network.

Competing interests: The authors declare no competing interests.

Acknowledgements: We thank the Andean Cat Global Genetics Project (Andean Cat Alliance), Wildlife Conservation Network and CONICYT Proyecto PAI 77190064.





Figure 1. The reported Andean Cat record (red dot) and the currently identified evolutionarily significant units for Andean Cat (green areas). Adapted from Cossíos et al. (2012).

(Patagonian steppe) 80km east of the Andes (Sorli et al. 2006; Novaro et al. 2010). This last record at 650m updated the known elevation range for the Andean Cat, which was until then thought to be above 3,500m (Lucherini & Vidal 2003). We have gained a more complete understanding of Andean Cat distribution, but some questions remain unanswered. Particularly in Argentina, there is a large region in the province of La Rioja where no records have been found, and despite sampling efforts in the neighbouring province of San Juan, only one record was found; these provinces provide a large amount of suitable habitat for Andean Cats (Marino et al. 2011).

Genetic diversity across the currently known distribution has been studied. The Andean Cat populations have low genetic diversity, and two evolutionarily significant units (ESU) have been suggested for Argentina (Cossíos et al. 2012). The two ESU are separated by a large gap in the distribution range between 26°S and 35°S, which corresponds to the mentioned area with suitable habitat, but no records in La Rioja province. Genetic information was not obtained from the only sample collected in San Juan province.



Image 1. Pelt of the Andean Cat individual poached in Las Cuevas, La Rioja Province, Argentina.

Here we present the first Andean Cat record for La Rioja province in northwestern Argentina (Image 1), from a pelt found in General Felipe Varela Department in the west of La Rioja Province (Figure 1) in an area called Las Cuevas (29.22°S, 68.71°W) at an elevation of approximately 1,815m. The animal was poached in retaliation for alleged harm to domestic goats, and the pelt was kept as ornament in Villa Unión City. We collected a sample from the skin and conducted genetic analysis as described in Cossíos et al. (2012) to confirm that it was an Andean Cat. Using multi-locus genotype data, further analysis is currently ongoing to assign this specimen to a known genetic population and ESU, and to integrate this new data into the overall genetic structure analysis within known Andean Cat populations.

This record is particularly important because it fills an extensive gap in the distribution range of the species and will also provide relevant genetic information for a better understanding of the relationship between the two currently identified evolutionarily significant units.

References

Andean Cat Allience (2011). Plan Estratégico para la Conservación del Gato Andino. 2011-2016. La Paz, Bolivia, 39pp.

- Cossíos, E.D., R.S. Walker, M. Lucherini, M. Ruiz-García & B. Angers (2012). Population structure and conservation of a high-altitude specialist, the Andean Cat *Leopardus jacobita*. *Endangered Species Research* 16(3): 283–294. https://doi.org/10.3354/esr00402
- Hunter, L. (2015). Wild Cats of the World. Bloomsbury Publishing, London, 240pp.

- Lucherini, M. & E.L. Vidal (2003). Intraguild competition as a potential factor affecting the conservation of two endangered cats in Argentina. *Endangered Species Update* 20(6): 211–220.
- Lucherini, M., J.I. Reppucci, R.S. Walker, M.L. Villalba, A. Wurstten, G. Gallardo, A. Iriarte, R. Villalobos & P. Perovic (2009). Activity pattern segregation of carnivores in the High Andes. *Journal of Mammalogy* 90(6): 1404–1409. https://doi.org/10.1644/09-MAMM-A-002R.1
- Marino, J., M. Bennett, D. Cossios, A. Iriarte, M. Lucherini, P. Pliscoff, C.S. Zubiri, L. Villalba & S. Walker (2011). Bioclimatic constraints to Andean Cat distribution: a modelling application for rare species. *Diversity and Distributions* 17(2): 311–322. https://doi.org/10.1111/ j.1472-4642.2011.00744.x
- Napolitano, C., M. Bennett, W.E. Johnson, S.J. O'Brien, P.A. Marquet, I. Barría, E. Poulin & A. Iriarte (2008). Ecological and biogeographical inferences on two sympatric and enigmatic Andean cat species using genetic identification of faecal samples. *Molecular Ecology* 17(2): 678–690. https://doi.org/10.1111/j.1365-294X.2007.03606.x
- Novaro, A., S. Walker, R. Palacios, M. Monteverde, S. Cañadell, L. Rivas & D. Cossíos (2010). Endangered Andean Cat distribution beyond the Andes in Patagonia. *Cat News* 53: 8–10.
- Reppucci, J., B. Gardner & M. Lucherini (2011). Estimating detection and density of the Andean Cat in the high Andes. *Journal of Mammalogy* 92(1): 140–147. https://doi.org/10.1644/10-MAMM-A-053.1
- Sorli, L.E., F.D. Martinez, U. Lardelli & S. Brandi (2006). Andean Cat in Mendoza, Argentina. Furthest south and at lowest elevation ever recorded. *Cat News* 44: 24.
- Villalba, L., L.M., S. Walker, N. Lagos, D. Cossíos, M. Bennett & J.C. Huaranca (2016). *Leopardus jacobita*. The IUCN Red List of Threatened Species 2016: e.T15452A50657407. Downloaded on 15 January 2018. https://doi.org/10.2305/IUCN.UK.2016-1.RLTS. T15452A50657407.en
- Walker, S.R., A.J. Novaro, P.G. Perovic, R. Palacios, E. Donadio, M. Lucherini, M. Pía & M.S. López (2007). Diets of three species of Andean carnivores in high-altitude deserts of Argentina. *Journal of Mammalogy* 88(2): 519–525. https://doi.org/10.1644/06-MAMM-A-172R.1



15278

- Dr. Kailash Chandra, Zoological Survey of India, Jabalpur, Madhya Pradesh, India
- Dr. Ansie Dippenaar-Schoeman, University of Pretoria, Queenswood, South Africa
- Dr. Rory Dow, National Museum of natural History Naturalis, The Netherlands
- Dr. Brian Fisher, California Academy of Sciences, USA
- Dr. Richard Gallon, llandudno, North Wales, LL30 1UP Dr. Hemant V. Ghate, Modern College, Pune, India
- Dr. M. Monwar Hossain, Jahangirnagar University, Dhaka, Bangladesh Mr. Jatishwor Singh Irungbam, Biology Centre CAS, Branišovská, Czech Republic.
- Dr. Ian J. Kitching, Natural History Museum, Cromwell Road, UK
- Dr. George Mathew, Kerala Forest Research Institute, Peechi, India
- Dr. John Noyes, Natural History Museum, London, UK
- Dr. Albert G. Orr, Griffith University, Nathan, Australia
- Dr. Nancy van der Poorten, Toronto, Canada
- Dr. Kareen Schnabel, NIWA, Wellington, New Zealand
- Dr. R.M. Sharma, (Retd.) Scientist, Zoological Survey of India, Pune, India
- Dr. Manju Siliwal, WILD, Coimbatore, Tamil Nadu, India
- Dr. G.P. Sinha, Botanical Survey of India, Allahabad, India
- Dr. K.A. Subramanian, Zoological Survey of India, New Alipore, Kolkata, India
- Dr. P.M. Sureshan, Zoological Survey of India, Kozhikode, Kerala, India
- Dr. R. Varatharajan, Manipur University, Imphal, Manipur, India
- Dr. Eduard Vives, Museu de Ciències Naturals de Barcelona, Terrassa, Spain
- Dr. James Young, Hong Kong Lepidopterists' Society, Hong Kong
- Dr. R. Sundararaj, Institute of Wood Science & Technology, Bengaluru, India Dr. M. Nithyanandan, Environmental Department, La Ala Al Kuwait Real Estate. Co. K.S.C., Kuwait
- Dr. Himender Bharti, Punjabi University, Punjab, India
- Mr. Purnendu Roy, London, UK
- Dr. Saito Motoki, The Butterfly Society of Japan, Tokyo, Japan
- Dr. Sanjay Sondhi, TITLI TRUST, Kalpavriksh, Dehradun, India
- Dr. Nguyen Thi Phuong Lien, Vietnam Academy of Science and Technology, Hanoi, Vietnam
- Dr. Nitin Kulkarni, Tropical Research Institute, Jabalpur, India
- Dr. Robin Wen Jiang Ngiam, National Parks Board, Singapore
- Dr. Lional Monod, Natural History Museum of Geneva, Genève, Switzerland.
- Dr. Asheesh Shivam, Nehru Gram Bharti University, Allahabad, India
- Dr. Rosana Moreira da Rocha, Universidade Federal do Paraná, Curitiba, Brasil
- Dr. Kurt R. Arnold, North Dakota State University, Saxony, Germany
- Dr. James M. Carpenter, American Museum of Natural History, New York, USA
- Dr. David M. Claborn, Missouri State University, Springfield, USA
- Dr. Kareen Schnabel, Marine Biologist, Wellington, New Zealand
- Dr. Amazonas Chagas Júnior, Universidade Federal de Mato Grosso, Cuiabá, Brasil
- Mr. Monsoon Jyoti Gogoi, Assam University, Silchar, Assam, India Dr. Heo Chong Chin, Universiti Teknologi MARA (UiTM), Selangor, Malaysia
- Dr. R.J. Shiel, University of Adelaide, SA 5005, Australia
- Dr. Siddharth Kulkarni, The George Washington University, Washington, USA
- Dr. Priyadarsanan Dharma Rajan, ATREE, Bengaluru, India
- Dr. Phil Alderslade, CSIRO Marine And Atmospheric Research, Hobart, Australia
- Dr. John E.N. Veron, Coral Reef Research, Townsville, Australia

Fishes

- Dr. Neelesh Dahanukar, IISER, Pune, Maharashtra, India
- Dr. Topiltzin Contreras MacBeath, Universidad Autónoma del estado de Morelos, México
- Dr. Heok Hee Ng, National University of Singapore, Science Drive, Singapore
- Dr. Rajeev Raghavan, St. Albert's College, Kochi, Kerala, India Dr. Robert D. Sluka, Chiltern Gateway Project, A Rocha UK, Southall, Middlesex, UK
- Dr. E. Vivekanandan, Central Marine Fisheries Research Institute, Chennai, India
- Dr. Davor Zanella, University of Zagreb, Zagreb, Croatia
- Dr. A. Biju Kumar, University of Kerala, Thiruvananthapuram, Kerala, India

Amphibians

Dr. Sushil K. Dutta, Indian Institute of Science, Bengaluru, Karnataka, India Dr. Annemarie Ohler, Muséum national d'Histoire naturelle, Paris, France

Reptiles

- Dr. Gernot Vogel, Heidelberg, Germany
- Dr. Raju Vyas, Vadodara, Gujarat, India
- Dr. Pritpal S. Soorae, Environment Agency, Abu Dubai, UAE.
- Prof. Dr. Wayne J. Fuller, Near East University, Mersin, Turkey
- Prof. Chandrashekher U. Rivonker, Goa University, Taleigao Plateau, Goa. India

Journal of Threatened Taxa is indexed/abstracted in Bibliography of Systematic Mycology, Biological Abstracts, BIOSIS Previews, CAB Abstracts, EBSCO, Google Scholar, Index Copernicus, Index Fungorum, JournalSeek, National Academy of Agricultural Sciences, NewJour, OCLC WorldCat, SCOPUS, Stanford University Libraries, Virtual Library of Biology, Zoological Records.

NAAS rating (India) 5.10

Birds

- Dr. Hem Sagar Baral, Charles Sturt University, NSW Australia
- Dr. Chris Bowden, Royal Society for the Protection of Birds, Sandy, UK
- Dr. Priya Davidar, Pondicherry University, Kalapet, Puducherry, India
- Dr. J.W. Duckworth, IUCN SSC, Bath, UK
- Dr. Rajah Jayapal, SACON, Coimbatore, Tamil Nadu, India
- Dr. Rajiv S. Kalsi, M.L.N. College, Yamuna Nagar, Haryana, India
- Dr. V. Santharam, Rishi Valley Education Centre, Chittoor Dt., Andhra Pradesh, India
- Dr. S. Balachandran, Bombay Natural History Society, Mumbai, India Mr. J. Praveen, Bengaluru, India
- Dr. C. Srinivasulu, Osmania University, Hyderabad, India Dr. K.S. Gopi Sundar, International Crane Foundation, Baraboo, USA
- Dr. Gombobaatar Sundev, Professor of Ornithology, Ulaanbaatar, Mongolia
- Prof. Reuven Yosef, International Birding & Research Centre, Eilat, Israel
- Dr. Taej Mundkur, Wetlands International, Wageningen, The Netherlands
- Dr. Carol Inskipp, Bishop Auckland Co., Durham, UK
- Dr. Tim Inskipp, Bishop Auckland Co., Durham, UK
- Dr. V. Gokula, National College, Tiruchirappalli, Tamil Nadu, India
- Dr. Arkady Lelej, Russian Academy of Sciences, Vladivostok, Russia

Mammals

Nepal

Brazil

Other Disciplines

Reviewers 2016-2018

- Dr. Giovanni Amori, CNR Institute of Ecosystem Studies, Rome, Italy
- Dr. Anwaruddin Chowdhury, Guwahati, India
- Dr. David Mallon, Zoological Society of London, UK Dr. Shomita Mukherjee, SACON, Coimbatore, Tamil Nadu, India
- Dr. Angie Appel, Wild Cat Network, Germany
- Dr. P.O. Nameer, Kerala Agricultural University, Thrissur, Kerala, India
- Dr. Ian Redmond, UNEP Convention on Migratory Species, Lansdown, UK
- Dr. Heidi S. Riddle, Riddle's Elephant and Wildlife Sanctuary, Arkansas, USA
- Dr. Karin Schwartz, George Mason University, Fairfax, Virginia.
- Dr. Lala A.K. Singh, Bhubaneswar, Orissa, India
- Dr. Mewa Singh, Mysore University, Mysore, India
- Dr. Paul Racey, University of Exeter, Devon, UK
- Dr. Honnavalli N. Kumara, SACON, Anaikatty P.O., Coimbatore, Tamil Nadu, India
- Dr. Nishith Dharaiya, HNG University, Patan, Gujarat, India
- Dr. Spartaco Gippoliti, Socio Onorario Società Italiana per la Storia della Fauna "Giuseppe Altobello", Rome, Italy
- Dr. Justus Joshua, Green Future Foundation, Tiruchirapalli, Tamil Nadu, India
- Dr. H. Raghuram, The American College, Madurai, Tamil Nadu, India
- Dr. Paul Bates, Harison Institute, Kent, UK
- Dr. Jim Sanderson, Small Wild Cat Conservation Foundation, Hartford, USA
- Dr. Dan Challender, University of Kent, Canterbury, UK

Dr. Aniruddha Belsare, Columbia MO 65203, USA (Veterinary)

Dr. Ulrike Streicher, University of Oregon, Eugene, USA (Veterinary)

Dr. Jamie R. Wood, Landcare Research, Canterbury, New Zealand Dr. Wendy Collinson-Jonker, Endangered Wildlife Trust, Gauteng, South Africa

Dr. Hari Balasubramanian, EcoAdvisors, Nova Scotia, Canada (Communities)

Due to pausity of space, the list of reviewers for 2016–2018 is available online.

The opinions expressed by the authors do not reflect the views of the Journal of Threatened Taxa, Wildlife Information Liaison Development Society, Zoo Outreach Organization, or any of the partners. The journal, the publisher, the host, and the partners are not responsible for the accuracy of the political

boundaries shown in the maps by the authors.

The Managing Editor, JoTT,

ravi@threatenedtaxa.org

Print copies of the Journal are available at cost. Write to:

c/o Wildlife Information Liaison Development Society,

No. 12, Thiruvannamalai Nagar, Saravanampatti - Kalapatti Road, Saravanampatti, Coimbatore, Tamil Nadu 641035, India

Dr. David Mallon, Manchester Metropolitan University, Derbyshire, UK Dr. Brian L. Cypher, California State University-Stanislaus, Bakersfield, CA Dr. S.S. Talmale, Zoological Survey of India, Pune, Maharashtra, India

Prof. Karan Bahadur Shah, Budhanilakantha Municipality, Okhalgaon, Kathmandu,

Dr. Mandar S. Paingankar, University of Pune, Pune, Maharashtra, India (Molecular)

Dr. Jack Tordoff, Critical Ecosystem Partnership Fund, Arlington, USA (Communities)

Dr. Rayanna Hellem Santos Bezerra, Universidade Federal de Sergipe, São Cristóvão,



The Journal of Threatened Taxa (JoTT) is dedicated to building evidence for conservation globally by publishing peer-reviewed articles online every month at a reasonably rapid rate at www.threatenedtaxa.org. All articles published in JoTT are registered under Creative Commons Attribution 4.0 International License unless otherwise mentioned. JoTT allows allows unrestricted use, reproduction, and distribution of articles in any medium by providing adequate credit to the author(s) and the source of publication.

ISSN 0974-7907 (Online) | ISSN 0974-7893 (Print)

February 2020 | Vol. 12 | No. 2 | Pages: 15219–15278 Date of Publication: 17 February 2020 (Online & Print) DOI: 10.11609/jott.2020.12.2.15219-15278

Editorial

Foreword to the second special issue on small wild cats – Angie Appel & Shomita Mukherjee, Pp. 15219–15220

Communications

Breaking barriers: Iberian Lynx Lynx pardinus Temminck, 1827
(Mammalia: Carnivora: Felidae) colonizing Olive groves

Germán Garrote, José Francisco Bueno, Manuel Ruiz,
Santiago de Lillo, José Manuel Martin, Manuel Moral &

Miguel Angel Simón, Pp. 15221–15228

Iberian Lynx *Lynx pardinus* Temminck, 1827 (Mammalia: Carnivora: Felidae) in central Spain: trophic niche of an isolated population

Pedro Alfaya Herbello, Ariadna Invernón & Germán Alonso,
 Pp. 15229–15237

New records of the Flat-headed Cat *Prionailurus planiceps* (Vigors & Horsfield, 1827) (Mammalia: Carnivora: Felidae) in western Sarawak, Malaysia

– Jayasilan Mohd-Azlan & Syaza Jailan Thaqifah, Pp. 15238– 15243

Temporal overlap between two sympatric carnivores in northwestern Peru and southwestern Ecuador

– Alvaro García-Olaechea & Cindy M. Hurtado, Pp. 15244–15250

Short Communications

First photographic record of Jungle Cat *Felis chaus* Schreber, 1777 (Mammalia: Carnivora: Felidae) in Haripur District, Pakistan

 Afzal Anjum, Angie Appel & Muhammad Kabir, Pp. 15251– 15255 New record on Asiatic Golden Cat *Catopuma temminckii* Vigors & Horsfield, 1827 (Mammalia: Carnivora: Felidae): photographic evidence of its westernmost distribution in Gaurishankar Conservation Area, Nepal

 Narayan Prasad Koju, Bijay Bashyal, Bishnu Prasad Pandey, Shankar Thami, Man Kumar Dhamala & Satya Narayan Shah, Pp. 15256–15261

First photographic evidence of the Asiatic Golden Cat Catopuma temminckii Vigors & Horsfield, 1827 (Mammalia: Carnivora: Felidae) in Sakteng Wildlife Sanctuary, Bhutan – Sonam Wangyel, Kumbu Dorji, Sonam Tobgay & Norbu Yangdon, Pp. 15262–15266

Jungle Cat *Felis chaus* Schreber, 1777 (Mammalia: Carnivora: Felidae) at high elevations in Annapurna Conservation Area, Nepal

Bikram Shrestha, Naresh Subedi & Ram Chandra Kandel,
 Pp. 15267–15271

Notes

Record of a 10-year old European Wildcat *Felis silvestris* silvestris Schreber, 1777 (Mammalia: Carnivora: Felidae) from Mt. Etna, Sicily, Italy – Stefano Anile, Sebastien Devillard, Clayton Kent Nielsen &

Mario Lo Valvo, Pp. 15272–15275

Filling a gap in Andean Cat *Leopardus jacobita* (Cornalia, 1865) (Mammalia: Carnivora: Felidae) distribution range: new record in La Rioja province, Argentina

Cintia Gisele Tellaeche, María de las Mercedes Guerisoli,
 Constanza Napolitano, Dante Luis Di Nucci & Juan Ignacio
 Reppucci, Pp. 15276–15278



Publisher & Host

Member

